

LAND USE COMMISSION List of Exhibits

RECEIVE

Docket No. A17-802/County of Kauai, Housing Agency Commission

Party: Intervenor Jean Nishida Souza

EXHIBIT NO.	DESCRIPTION	PARTY: OBJECTIONS	ADMIT
1	Maps/Aerial Photos	None	06/28/17
1A	Kauai Satellite Photo	None	00/20/17
1B	Hanapepe-Eleele-Numila Sat Photo	None	
1C	Kauai Map	None	
2	Written Testimony of Intervenor Jean Nishida Souza	None	06/28/17
3	Petitioner Exhibit 23, Kauai County General Plan, January 2017 Departmental Draft, Table 1-1, Page 1-3		
		None	06/29/17
4	Photo of Hanapepe Salt Pans (07/04/17)		
5	Photo of Hanapepe Salt Pans (07/04/17)		
6	Photo of King Tide – Beach fronting Hanapepe Salt Pans (06/23/17)		
7	Photo from Salt Pond Beach Park looking toward beach fronting Hanapepe Salt Pans area (07/04/17)		
8	Photo of lands makai of Petition Area from Port Allen Cemetery looking toward Habitat homes, Eleele (07/04/17)		
9	Photo of Glass Beach, Eleele (07/04/17)		
10	Photo of Port Allen Cemetery, aka McBryde Cemetery (07/04/17)		
2			



STATE OF HAWAII LAND USE COMMISSION

Intervenor Exhibit 1

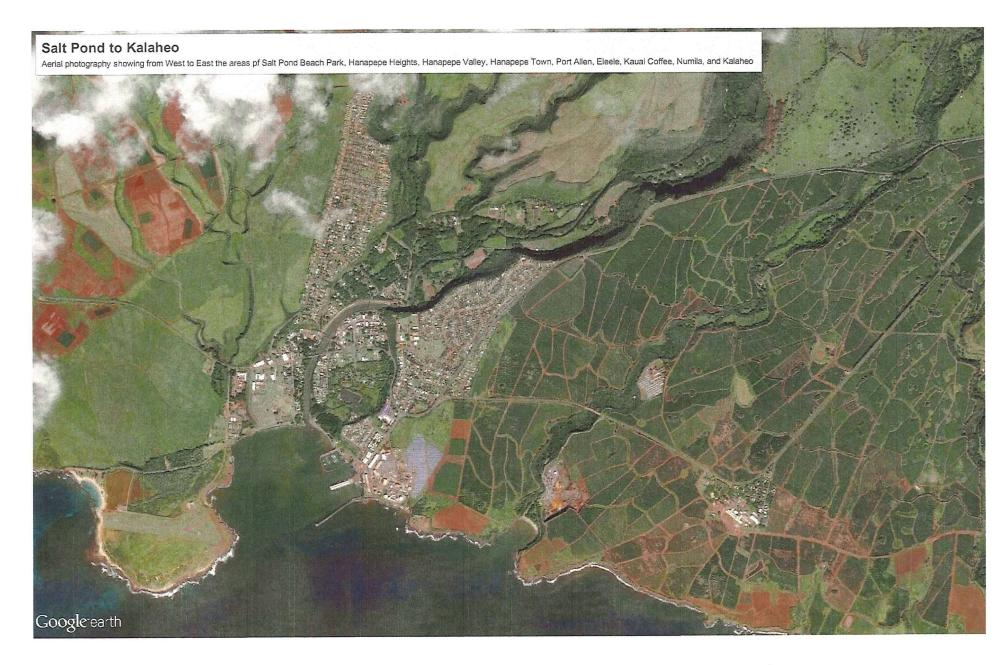
.

ORIGINAL

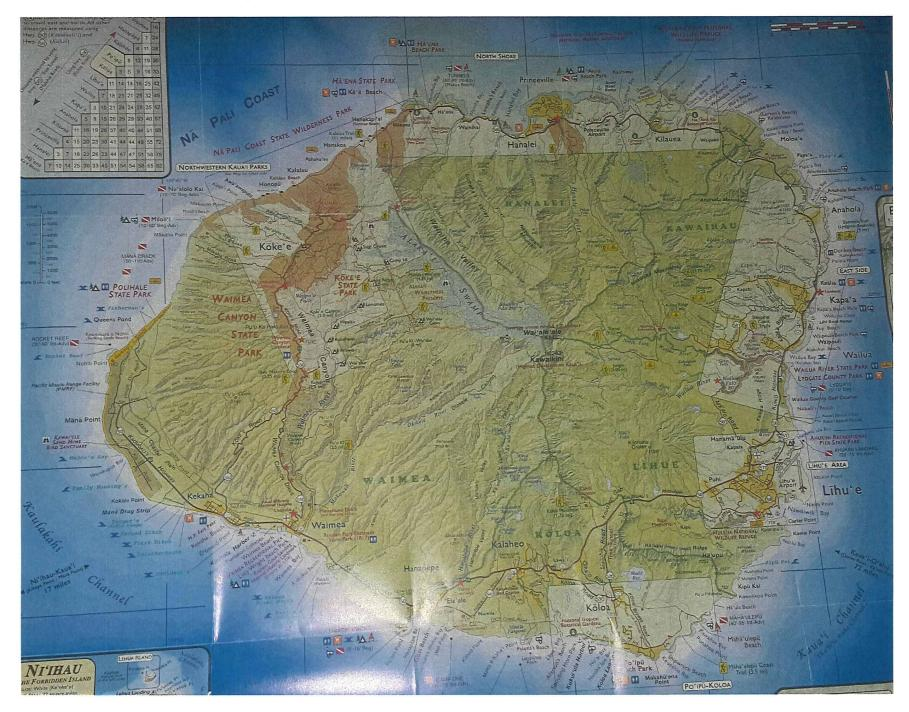
Intervenor Exhibit 1A: Kauai Satellite Photo



Intervenor Exhibit 1B: Hanapepe-Eleele-Numila Sat Photo



Intervenor Exhibit 1C: Kauai Map



ORIGINAL



Intervenor Exhibit 3

From Petitioner Exhibit 23, Kauai County General Plan, Departmental Draft, January 2017, Table 1-1, Page 1-2

Table 1-1. Kaua'i County Population, Island wide and By District (1990-2035)

	1990	2000	2010	2020	2030	2035
County of Kaua'i	51,676	58,463	67,091	74,693	83,328	88,013
Līhu'e	11,169	12,507	14,683	18,017	21,595	23,456
South Kaua'i	9,600	10,545	11,696	13,623	15,737	16,855
Hanapēpē - 'Ele'ele	3,873	4,362	6,157	6,463	6,860	7,094
Waimea-Kekaha	4,698	5,660	5,561	5,901	6,323	6,566
North Shore	5,913	6,605	8,002	8,286	8,686	8,933
East Kaua'i	16,192	18,784	20,992	22,403	24,128	25,110

Intervenor Exhibit 4: Photo of Hanapepe Salt Pans (07/04/17)



Intervenor Exhibit 5: Photo of Hanapepe Salt Pans (07/04/17)



Intervenor Exhibit 6: Photo of King Tide – Beach fronting Hanapepe Salt Pans (06/23/17)



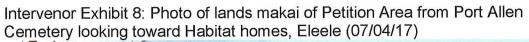
Intervenor Exhibit 7: Photo from Salt Pond Beach Park looking toward beach fronting Hanapepe Salt Pans area (07/04/17)




ORIGINAL


m

1 m





Intervenor Exhibit 9: Photo of Glass Beach, Eleele (07/04/17)



Intervenor Exhibit 10: Photo of Port Allen Cemetery, aka McBryde Cemetery (07/04/17)

