

CRAIG K. HIRAI EXECUTIVE DIRECTOR

STATE OF HAWAII

DEPARTMENT OF BUSINESS, ECONOMIC DEVELOPMENT AND TOURISM HAWAII HOUSING FINANCE AND DEVELOPMENT CORPORATION 677 QUEEN STREET, SUITE 300 Honolulu, Hawaii 96813 FAX: (808) 587-0600

IN REPLY REFER TO:

15:DEV/0102

October 5, 2015

To:	Daniel E. Orodenker, Executive Officer Land Use Commission	015 OCT -	- AND USE STATE 0
From: 分	Craig K. Hirat	ь А 8:	COMMISS OF HAWAI
Subject:	Docket No. A89-652 – Annual Report for 2015 Villages of Leiali'i Lahaina, Maui, Hawaii	56	NOISION

Pursuant to the Land Use Commission's (LUC) Decision and Order in Docket No. A89-652, transmitted herewith is an original and one copy of an annual report on the status of the Villages of Leiali'i (VOL) development and our progress in complying with conditions imposed by the LUC. See attached Exhibits A and A-1. In accordance with the LUC's letter to the Hawaii Housing Finance and Development Corporation (HHFDC) dated October 1, 2007, an electronic pdf version of the annual report is being concurrently emailed to the LUC at LUC@dbedt.hawaii.gov.

Land Use Commission Action

Reclassification of approximately 1,097.765 acres from Agricultural District into Urban District, situate at Wahikuli, Lahaina, Island of Maui, State of Hawaii, identified as Maui Tax Map Keys: 4-5-21: 9; portion of 3; portion of 4; portion of 5; and 4-5-14: 58, for the development of the VOL project was approved by the LUC on May 18, 1990.

Project Status

In accordance with Act 350, Session Laws of Hawaii (SLH) 1997, as of July 1, 1998, the Housing Finance and Development Corporation (HFDC) was combined with the Hawaii Housing Authority into one successor agency, the Housing and Community Development Corporation of Hawaii (HCDCH). In accordance with Act 196 SLH 2005, and Act 180 SLH 2006, as of July 1, 2006, HCDCH was split into two successor agencies, the Hawaii Public Housing Authority and HHFDC.

DAVID Y. IGE GOVERNOR

On December 8, 1993, the State of Hawaii on behalf of HHFDC's predecessor agency, the Housing Finance and Development Corporation (HFDC), filed a condemnation action against Amfac Property Investment, et al, for a gravity line sewer system between VOL and the Lahaina Wastewater Reclamation Facility. A settlement agreement was executed on September 22, 1995 but its terms were never effectuated because development at VOL was suspended due to the ceded lands litigation. A stipulation to dismiss the condemnation action was filed at the Second Circuit Court on May 17, 2013 and HHFDC received the deposit check of \$13,000 for the sewer easement from the Second Circuit Court dated August 12, 2013.

The Department of Land and Natural Resources and HHFDC are the landowners and HHFDC is the master developer of the VOL project in Lahaina, Maui, Hawaii. HHFDC acquired title to approximately 544 acres of the VOL project from DLNR by Land Patent Grant No. S-15,792 dated November 4, 1994.

On November 4, 1994 and November 7, 1994, OHA and Aluli, et al., filed lawsuits against DLNR and HHFDC's predecessor agency, the Housing Finance and Development Corporation (HFDC), aimed at: 1) stopping the alienation of lands from the public land trust to private third parties, and 2) ordering a reappraisal of the subject lands.

On July 14, 1995, the plaintiffs consolidated and amended their lawsuits to name only HFDC as defendant and to stop alienation of public trust lands.

On July 17, 1995, the Attorney General issued a legal opinion affirming the State's right to alienate or dispose of ceded lands provided that the public land trust was compensated.

On August 10, 1995, the Governor requested that HFDC proceed with the projects which were held in abeyance due to the ceded lands issue. However, a cloud remained on the title due to the unresolved lawsuits.

A trial on the alienation issue was held in November 2001. On December 5, 2002, State Circuit Judge Sabrina McKenna ruled that the State could sell ceded lands.

On January 31, 2008, the Hawaii Supreme Court overturned the trial court's decision and held that the State of Hawaii was barred from selling, exchanging, or transferring ceded lands to any third party. On April 29, 2008, the Attorney General announced that a Petition for a Writ of Certiorari was filed with the U.S. Supreme Court seeking to overturn the Hawaii Supreme Court decision. On June 4, 2008, the Circuit Court of the State of Hawaii implemented the decision of the Hawaii Supreme Court and entered an injunction order barring the State of Hawaii from selling or transferring ceded lands to

third parties, "except that the State of Hawaii, and its departments, agencies, agents, officers, and employees may continue its practice of transferring remnants, and issuing licenses, permits, easements and leases concerning ceded lands."

In October 2008, the U.S. Supreme Court decided to hear the State's appeal of the Hawaii Supreme Court decision. Arguments were heard by the U.S. Supreme Court on February 25, 2009 and on March 31, 2009, the U.S. Supreme Court unanimously reversed the decision of the Hawaii Supreme Court on the grounds that the U.S. Apology Resolution did not prevent the alienation of ceded lands, and remanded the case back to the Hawaii Supreme Court for further action. On May 6, 2009, The Honolulu Advertiser reported that the ceded lands litigation had been settled for all plaintiffs, except one (Jonathan Osorio). On October 28, 2009, the Honolulu Advertiser reported that the ceded lands litigation by the remaining plaintiff, Osorio, was ordered dismissed by the Hawaii Supreme Court.

On July 13, 2009, the Governor signed SB1677 SD1 HD2 CD1 into law as Act 176 SLH 2009. This Act requires a community informational meeting, appraisal and two-thirds vote approval of both houses of the legislature for conveyance of State land to third parties in fee simple. Act 176 was amended by Act 169 SLH 2011 and is now codified as Section 171-64.7, Hawaii Revised Statutes (HRS).

The subdivision improvements for Village 1A, consisting of 104 single family lots on 24.617 gross acres, were completed and accepted from the contractor, Goodfellow Bros., Inc., on December 15, 1993, however not dedicated because the County has refused dedication because of the ceded lands litigation. The County of Maui granted final subdivision approval of Village 1A on September 8, 1994. See attached Exhibit A-2.

On August 21, 2000, HCDCH filed a motion with the LUC to amend Condition No. 9 of the Decision and Order for this project. The motion sought to amend the affordable housing requirement of 60% of the units to families up to 120% of the HUD median income for the County of Maui to a requirement established by agreement with the County. This matter came up for hearing before the LUC on October 18, 2000 but was continued.

Meanwhile, Act 100, SLH 2001 was enacted which waived, for undeveloped lands at VOL, the affordable housing requirement of 60% of the units to families up to 120% of the HUD median income for the County of Maui imposed by Act 15 SLH 1988, to a requirement established by agreement between HCDCH and the County of Maui.

On November 23, 2003, the Department of Hawaiian Home Lands (DHHL) expressed an interest in acquiring certain HCDCH lands including Village 8 of the Villages of Kapolei and Village 1A of the VOL. On May 13, 2004, the HCDCH Board approved the

negotiations with DHHL to sell HCDCH's interest in Village 8 of the Villages of Kapolei, Villages 1A and 1B of the VOL, and the undeveloped lands at the Villages of La'i'opua. On June 17, 2004, the HCDCH Board approved the execution of a transfer agreement to sell the following properties to DHHL at a price of \$33 million in equal annual payments over a 15 year period:

- Village 8 of the Villages of Kapolei;
- Villages 1A (24.617 acres; TMK 4-5-36: 1-111) and 1B (50.858 acres; TMK 4-5-21: 20) of the VOL;
- HCDCH's interest in the undeveloped lands at the Villages of La'i'opua, except Villages 9 and 10; and
- Waiahole Valley Agricultural Park Subdivision and Residential Subdivision.

On July 20, 2004, the Hawaiian Homes Commission approved the transfer of the above properties to DHHL. A transfer agreement identifying all terms and conditions of the sale was executed by DHHL, DLNR and HCDCH on December 30, 2004 (Transfer Agreement). In the Transfer Agreement, DHHL is required to comply with all conditions of the LUC Decision and Order in Docket No. A89-652 and continue with the annual reporting requirements to the LUC for Villages 1A and 1B of the VOL development, and comply with all conditions of the LUC Decision and Order in Docket No. A90-660 and continue with the annual reporting requirements to the LUC Decision and Order in Docket No. A90-660 and continue with the annual reporting requirements to the LUC for the Villages of La'i'opua development.

In accordance with the Transfer Agreement, Villages 1A and 1B of VOL were conveyed to DHHL by quitclaim deed dated April 8, 2005.

On May 2, 2006, HCDCH and DHHL executed the First Amendment of Transfer Agreement which essentially modifies the Transfer Agreement as follows:

- Excludes the Waiahole Valley Agricultural Park Subdivision and Residential Subdivision from the sale to DHHL;
- Excludes the non-ceded lands at the Villages of La'i'opua from the sale to DHHL; and
- Includes Village 10 at the Villages of La'i'opua in the sale to DHHL.

HHFDC received a copy of DHHL's 2005 Annual Report of Villages 1A and 1B of the Villages of Leiali'i to the LUC dated May 26, 2006. In 2007, DHHL completed the construction of homes on 104 houselots in Village 1A and the conveyance of these homes to their native Hawaiian beneficiaries.

On July 11, 2013, the HHFDC Board of Directors approved DHHL's request to reduce its annual payment of \$2.2 million to HHFDC on the remaining balance of \$13.2 million (out of a total of \$33 million pursuant to the Transfer Agreement) to \$1.7 million per year over 8 years with a final payment of \$1.3 million in year 2021.

By letter dated May 12, 2011, HHFDC informed the LUC of its intent to withdraw ceded remnant Lots 7 and 9 of File Plan 2128 (total of 0.22 acre) from its escrow arrangement with Forest City Hawaii Kona, LLC for the Kamakana Villages at Keahuolu development. Lots 7 and 9 were formerly a part of the Villages of La'i'opua project, LUC Docket No. A90-660. Lots 7 and 9 were re-conveyed to HHFDC by Quitclaim Deed dated September 22, 2011.

At the request of the Department of Transportation (DOT), on September 16, 2004, the HCDCH Board approved the sale of the following remnant areas to the DOT for Phase 1A of the Lahaina By-Pass Highway:

•	Parcel 2	0.159 Acre	TMK (2) 4-5-21: por. 003
•	Slope Easement 2	0.055 Acre	TMK (2) 4-5-21: por. 003

Slope Easement 3

0.055 Acre TMK (2) 4-5-21: por. 003 0.174 Acre TMK (2) 4-5-21: por. 003

Conveyance documents for Parcel 2 and Slope Easement 3 to DOT were recorded at the Bureau of Conveyances on December 8, 2006. Slope Easement 2 was not needed by DOT.

By easement dated September 12, 2006, HHFDC granted easements to Hawaiian Telcom, Inc. and Maui Electric Company, Limited, for telecommunications equipment on approximately 1,125 square feet mauka and adjacent to Village 1A to service the neighborhood of the Villages of Leiali'i.

In November 2006, the DOT selected Hawaiian Dredging Construction Co. for Phase 1A of the Lahaina By-Pass Highway at a cost of \$48 million. Phase 1A is a two-Iane highway connecting Lahainaluna Road to the County's Keawe Street Extension project. Due to the discovery of archaeologically significant agricultural terraces in the alignment of the By-Pass Highway within the Villages of Leiali'i project by Kahoma Stream, DOT re-aligned the By-Pass Highway within the Villages of Leiali'i project to curve farther makai into a T-intersection with the County's Keawe Street Extension, and allowed the Villages of Leiali'i a second access to its mauka lands at a location between its intersections with Keawe Street and Leaili'i Parkway. An Environmental Assessment for this realignment was completed by DOT in 2009.

On December 19, 2008, the HHFDC Board of Directors approved the subdivision and dedication of the rights-of-way over the Villages of Leiali'i project to the DOT for the realigned Phase 1A of the Bypass Highway as well as the County's Keawe Street Extension Project. DOT is working on ROW maps for HHFDC approval and conveyance to DOT. Construction of the Bypass Highway commenced in December 2008 from the south end of Phase 1A.

On January 11, 2007, the HHFDC Board of Directors approved the conveyance of land and drainage easements to the County of Maui for their Keawe Street Extension project. This project is located at the southerly portion of the Villages of Leiali'i project and will

extend the existing Keawe Street to provide a connection from Honoapiilani Highway to Phase 1A of the Lahaina By-Pass Highway. Because of the realignment of the By-Pass Highway, DOT has undertaken the completion of the Keawe Street Extension project as part of Phase 1A of the By-pass Highway project.

On November 5, 2007, HHFDC procured Belt Collins Hawaii Ltd. to complete an update of the master plan and an EIS for the Villages of Leiali'i project. Two draft land use plans were completed and distributed to government agencies and stakeholders for comments on July 9, 2008 and a community meeting on the draft land use plans was held on January 28, 2009 at the Lahaina Civic Center. Approximately 60 people were in attendance and 24 provided comments. The revised master plan for the Villages of Leiali'i was completed in December 2009 and HHFDC issued a Notice to Proceed to commence an EIS for the revised master plan on December 23, 2009. An EIS Preparation Notice was published in the OEQC Bulletin on March 8, 2010 and a notice of a Draft EIS was published in the OEQC Bulletin on December 23, 2010. Based on comments to the Draft EIS, HHFDC completed a Supplemental Cultural Impact Assessment in April 2012. On October 23, 2012, a notice of the Final EIS was published in the OEQC Bulletin. The Governor accepted the Final EIS on December 7, 2012 and the notice of Governor's acceptance was published in the OEQC bulletin on December 23, 1012.

HHFDC has had discussions with OHA and DHHL for the resumption of development of affordable housing at the Villages of Leiali'i under a mutually agreeable arrangement. In accordance with any agreement with OHA and DHHL, upon completion of the revised master plan and the EIS for the Villages of Leiali'i, HHFDC proposes to procure a developer through the issuance of a Request for Proposals (RFP) for the initial development of the Villages of Leiali'i, on the lands makai of the By-Pass Highway (Phase A), in leasehold, or in compliance with Section 171-64.7, HRS. Because of the revision of the Villages of Leiali'i master plan, e.g., the elimination of a golf course, the RFP developer may be required to seek a re-approval of the Villages of Leiali'i project by the LUC.

On August 16, 2010, HHFDC retained Belt Collins Hawaii Ltd. to update the water master plan and to complete a Phase A Master Plan for the VOL. HHFDC received a final report on May 23, 2011.

At the request of the County of Maui Department of Water Supply (DWS), the HHFDC Board of Directors approved a 15' waterline easement on the makai (western) portion of the Villages of Leiali'i project at TMK (2) 4-5-21: 3, near the existing Easements A and B of EO No. 2189, TMK (2) 4-5-14: 58, for the County's waterline replacement project to service the existing Wahikuli Houselots Subdivision. The waterline replacement project was completed in summer of 2009 and a final Nonexclusive Waterline Easement executed by HHFDC was submitted to DWS on January 26, 2012 but DWS has not

processed the easement. If the new 15' easement is finalized by DWS, the existing Easements A and B and EO No. 2189 will be cancelled.

On August 14, 2009, the Board of Land and Natural Resources (BLNR) approved the set aside of TMK (2) 4-5-21: 4 to the Department of Fish and Wildlife for an off-highway vehicle park, subject to withdrawal of lands south of Hahakea Gulch for the Villages of Leiali'i project, and a management right of entry to HHFDC over TMK (2) 4-5-21: 4 for lands south of Hahakea Gulch as well as over TMK (2) 4-5-21: 22. In accordance with this BLNR approval, a Management Right of Entry dated September 3, 2009 was issued by DLNR to HHFDC for the VOL lands mauka of the By-Pass Highway (Mauka Lands), TMK (2) 4-5-21: 4 (por.) and 22 (por.).

On December 22, 2009, HHFDC published a Request for Interest for solar renewable energy projects on approximately 23 acres of the proposed light industrial area at the southern portion of the Villages of Leiali'i project, TMK (2) 4-5-21: 3 (por.). On January 22, 2010, HHFDC received two proposals and on March 10, 2010, HHFDC issued a conditional selection letter to HEA Hawaii Solar, LLC. On August 5, 2010, a right-ofentry was issued to HEA for planning studies at the proposed site. On April 4, 2013, HHFDC sent HEA Solar a letter withdrawing HHFDC's conditional selection of HEA Solar's proposal. The letter was returned undeliverable so HHFDC emailed a copy to D. Goode, V.P., on April 10, 2013.

On October 8, 2010, Kahoma Land LLC published notice of a Finding of No Significant Impact of a Final Environmental Assessment for Proposed Kahoma Access Easements over VOL in the OEQC Bulletin. HHFDC sent Kahoma Land a draft MOU for access easements over VOL in exchange for easements for water system improvements over Kahoma Land lands for VOL on June 16, 2011 and received Kahoma Lands' comments on November 14, 2011. On December 9, 2011, BLNR approved access and utility easements over the VOL Mauka Lands to Kahoma Land. Negotiations are ongoing.

On October 11, 2012, the HHFDC Board of Directors approved the conveyance of remnant Lots 8 (0.15 acre) and 9 (1.86 acres) of File Plan 2132, TMK (2) 4-5-021: 003 (portion of), to the County of Maui for existing Kahoma Stream Flood Control improvements and the DOT for Phase 1A of the Bypass Highway, pending finalization of the Right-of-Way maps and subdivision of the parcels by DOT.

In 2008, the Maui County Council began creating a Draft Maui Island Plan (MIP) that established new Urban Growth boundaries (UGB) to direct future growth on Maui. The draft version of the MIP, dated December 2010, included 181 acres and 800 residential units in VOL Phase A in the UGB. On August 2, 2012, the Council General Plan Committee voted to include all of Leiali'i makai of the Bypass Highway in the plan. The Council then reversed itself and on October 22, 2012 deleted the project in its entirety, but on October 24, 2012, reinstated a portion of the makai portion of the project by

including 245 acres and 1,200 units. The planning horizon for the MIP is until 2030. The VOL master plan includes between 2,923 and 4,105 residential units in Phases A and B (mauka of the Bypass Highway). (On the other hand, the VOL project lies within the project area reclassified by the State Land Use Commission in 1990 and is recognized by the Maui County in the West Maui Community Plan in 1996.) The bill passed on December 21, 2012. The Mayor signed the bill into law on December 28, 2012.

On January 10, 2013, the HHFDC Board of Directors approved the set aside of lands from DLNR to HHFDC for the balance of the Villages of Leiali'i and its offsite water system.

On February 28, 2014, HHFDC met with DHHL to discuss options for proceeding at the Villages of Leiali'i. Followup meetings were held on July 11, and August 26, 2014.

On February 9, 2015 and June 12, 2015, HHFDC met with DHHL to discuss options for proceeding at the Villages of Leiali'i. On October 3, 2014, HHFDC met with the Mayor of the County of Maui to discuss options for proceeding at Leiali'i. A followup meeting with the County Department of Public Works was held on October 16, 2014. On February 20, 2015, HHFDC met with DLNR to discuss options for proceeding at the Villages of Leiali'i.

Land Use Conditions

The following is a progress report on conditions imposed by the LUC for the VOL development:

Condition No. 1:

The survey of the Property to identify structures relating to the sugar cane plantation and the significance of any identified structures shall be evaluated. Findings shall be submitted in report format to the State's Historic Preservation Program. If significant, acceptable mitigation measures for their treatment shall be worked out in consultation with the State Historical Preservation Program and shall be included in a detailed mitigational plan.

In addition, sites 2478, 2479, 2481, 2482 and 2484 shall undergo data recovery. Sites 2480, 2483, 2485, 2488, 1203 and 2486 shall be preserved. A detailed mitigation plan, with preservation and data recovery components shall be submitted to the State Historic Preservation Program for approval prior to the implementation of such plan.

Petitioner shall also cause work to stop immediately and shall contact the State Historic Preservation Office should archaeological resources such as artifacts, shell, bone, or

charcoal deposits, human burial, rock or coral alignments, pavings or walls be encountered during the project development.

<u>Status:</u> On October 2, 1997, a final report on the inventory of Pioneer Mill Co.'s sugarcane plantation structures was submitted to the State Historic Preservation Division (SHPD). In October 1997, a HABS and HAER Level 2 recording of the irrigation features in the project site, identified as State Site 50-50-03-4420, Wahikuli Ahupua'a, Lahaina District, Island of Maui, TMK: 4-5-21: 3, 18-20, 22 (SHPD Doc. No. 9709BD12) was completed and a report filed with SHPD. By letters dated November 25, 1997 and December 17, 1998, SHPD accepted the report and its mitigation.

Condition No. 2:

Petitioner shall cause all prospective occupants to be informed of (a) possible odor, noise, and dust pollution resulting from surrounding agricultural operations, and (b) the Hawaii Right-to-Farm Act, Chapter 165, HRS which limits the circumstances under which pre-existing farming activities may be deemed a nuisance.

<u>Status</u>: HHFDC plans to procure developer(s) for the VOL project through a Request For Proposals process. The developer(s) shall be required to comply with the requirements of the LUC.

Condition No. 3:

Petitioner shall develop the golf course in compliance with the provisions of the document entitled "Eight (8) Conditions Applicable to New Golf Course Development" dated April 7, 1989.

<u>Status</u>: HHFDC plans to procure developer(s) for the VOL project through a Request For Proposals process. The developer(s) shall be required to comply with the requirements of the LUC.

Condition No. 4:

Petitioner shall submit a revised traffic report that addresses the secondary impacts on County roadways and pedestrian traffic to the Maui Department of Public Works for review and approval prior to submittal of the Project's traffic master plan.

Status: This condition was satisfied in May 1992.

Condition No. 5:

Petitioner shall coordinate with the Maui Department of Water Supply, adjoining land owners, and/or other Federal, State or County agencies regarding measures designed to obtain the required water for the Project. Petitioner shall fund on an equitable basis, necessary water sources, storage, transmission facilities, and filtration system development.

<u>Status</u>: HHFDC plans to procure developer(s) for the VOL project through a Request For Proposals process. The developer(s) shall be required to comply with the requirements of the LUC.

Condition No. 6:

Petitioner shall participate pro-rata in the funding, development, and construction of improvements to the Lahaina Wastewater Treatment Plant. Occupancy of the housing units shall be phased with the increased capacity of the treatment plant.

<u>Status</u>: HFDC participated with the County of Maui in the expansion of the Lahaina Wastewater Treatment Plant in accordance with an agreement dated September 13, 1991. The expansion was completed in 1994 and provided for 1.8 mgd of sewer capacity for the VOL project, however, in accordance with HFDC's agreement with the County, any capacity not used before September 13, 2006 may be used by the County. By letter dated November 10, 2005, the County of Maui refused HCDCH's request for an extension, and therefore HCDCH's sewer capacity agreement with the County for the VOL project lapsed on September 13, 2006.

Condition No. 7:

Petitioner shall fund and construct all necessary drainage improvements which are within the property. The drainage plans shall be submitted to DOT and the County of Maui, Department of Public Works.

<u>Status</u>: HHFDC plans to procure developer(s) for the VOL project through a Request For Proposals process. The developer(s) shall be required to comply with the requirements of the LUC.

Condition No. 8:

Petitioner shall make land, with infrastructure up to the lots, available to the State Department of Education (DOE) for the development of school facilities.

<u>Status</u>: HHFDC plans to procure developer(s) for the VOL project through a Request For Proposals process. The developer(s) shall be required to comply with the requirements of the LUC.

Condition No. 9:

Petitioner shall provide housing opportunities for low, low-moderate, and moderate income residents of the State of Hawaii by offering for sale or lease a number of units equal to 60% of the residential units in the Petition Area at prices which families with an income range of up to one hundred twenty percent (120%) of the County of Maui's median income can afford.

<u>Status</u>: In October 2000, the HCDCH requested the State Land Use Commission to amend the condition to allow the County of Maui to establish the affordable housing condition in consultation with the HCDCH. However, the Commission believed they did not have the authority to amend the Act 15 provision and deferred decision-making on HCDCH's request. Meanwhile, Act 100 SLH 2001 was enacted which waived, for undeveloped lands at VOL, the affordable housing requirement of 60% of the units to families up to 120% of the HUD median income for the County of Maui imposed by Act 15 SLH 1988, to a requirement established by agreement between HHFDC and the County of Maui.

Condition No. 10:

Petitioner shall coordinate with the County of Maui development of the Project in conjunction with the improvements to County services and facilities such as fire and police protection.

<u>Status</u>: HHFDC plans to procure developer(s) for the VOL project through a Request For Proposals process. The developer(s) shall be required to comply with the requirements of the LUC.

Condition No. 11:

All infrastructure improvements for the Project shall be developed in accordance with County of Maui standards.

<u>Status</u>: To date, all existing infrastructure improvements such as water, sewer, drainage, and roadway systems were constructed in accordance with County of Maui standards.

Condition No. 12:

Petitioner shall submit to the County of Maui, Department of Public Works all master plans for drainage, water, roadways, utilities, and sewers for review and approval prior to submittal of the individual construction plans of the various villages.

Status: This condition was previously satisfied in 1992.

Condition No. 13:

The State of Hawaii shall maintain responsibility for the preservation area which includes the existing crater and reservoirs.

<u>Status</u>: The area including the existing crater and water reservoir will be preserved as open space. HHFDC plans to procure developer(s) for the VOL project through a Request For Proposals process. The developer(s) shall be required to comply with the requirements of the LUC.

Condition No. 14:

Petitioners shall fund, design, and construct improvements to the various community/neighborhood parks including but not limited to grading, installation of landscaping and irrigation, construction of retaining walls and safety fences, and installation of service utilities.

<u>Status</u>: HHFDC plans to procure developer(s) for the VOL project through a Request For Proposals process. The developer(s) shall be required to comply with the requirements of the LUC.

Condition No. 15:

Restrictive covenants for the golf course shall include conditions regarding preferential rates and tee times for the resident golfer. Rates shall not exceed 200% of the municipal course rates of the County of Maui and at least 50% of the prime tee times shall be reserved for the resident golfer.

<u>Status</u>: As of September 1999, PMCo ceased its sugar cultivation and the lands have been fallow since. HHFDC plans to procure developer(s) for the VOL project through a Request For Proposals process. The developer(s) shall be required to comply with the requirements of the LUC.

Condition No. 16:

Petitioner shall incorporate noise attenuation measures or devices to reduce noise impacts along Honoapiilani Highway, by-pass highway and cane haul road.

<u>Status</u>: HHFDC plans to procure developer(s) for the VOL project through a Request For Proposals process. The developer(s) shall be required to comply with the requirements of the LUC.

Condition No. 17:

Petitioner shall incorporate appropriate measures to mitigate impacts from wind, etc., along the existing and proposed highways and cane haul roads.

<u>Status</u>: HHFDC plans to procure developer(s) for the VOL project through a Request For Proposals process. The developer(s) shall be required to comply with the requirements of the LUC.

Condition No. 18:

Petitioner shall not commence the construction of Villages 7 through 11 until the construction of the by-pass road through the Petition Area is substantially underway.

<u>Status</u>: Villages 6 (previously 7) through 14 (previously 11) will not be developed until the construction of the by-pass highway is substantially underway. HHFDC may request approval to install non-traffic-generating improvements such as water, sewer reclamation and drainage improvements, above the by-pass highway, as required by the residential development makai of the by-pass highway.

Condition No. 19:

Conditions requiring County agency review, coordination, or approval are subject to the powers of the HFDC as expressed in Act 15, Session Laws of Hawaii, 1988.

<u>Status</u>: As of July 1, 2006, all requests for County approvals, exemptions, waivers, and variances will be processed through the County under Chapter 201H, HRS, pursuant to Act 180, SLH 2006.

Condition No. 20:

Petitioner shall develop the Property in substantial compliance with representations made to the Land Use Commission in obtaining reclassification of the Property.

> <u>Status</u>: Except for future changes in housing policy, unit count, marketing strategy and pricing, HHFDC plans to continue development of the property in substantial compliance with the representations made to the Land Use Commission in obtaining this reclassification of the property. In the event new housing policies are adopted which adversely impact HHFDC's ability to satisfy the above-stated conditions, HHFDC will inform the Land Use Commission of the appropriate course of action.

Condition No. 21:

Petitioner shall file annual reports to the Commission, the Office of State Planning, and the County of Maui Planning Department in connection with the status of the Project and petitioner's progress in complying with the conditions imposed.

<u>Status</u>: Annual reports regarding the status of this Project will continue to be filed with the County of Maui Planning Department, the Office of State Planning, and the State Land Use Commission.

Condition No. 22:

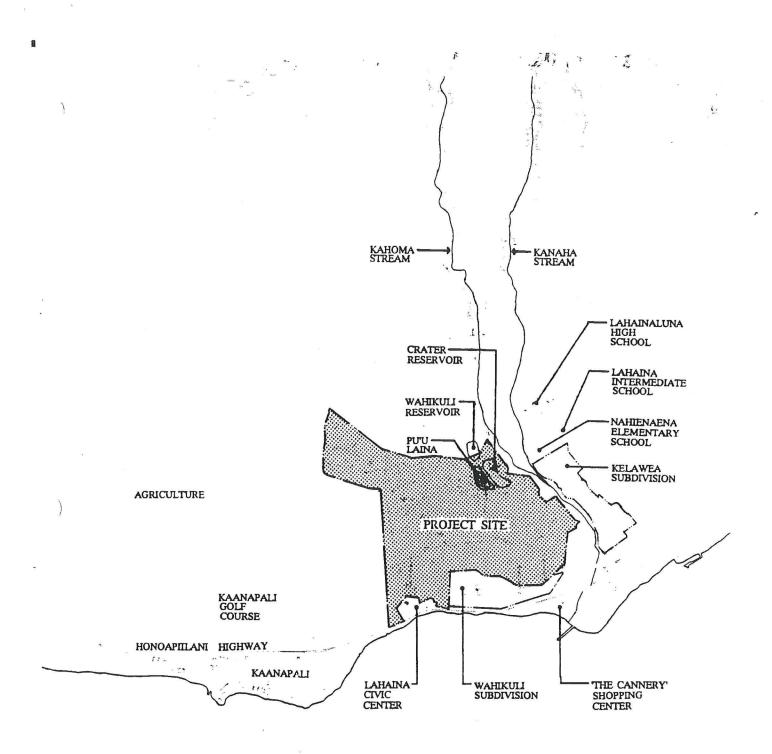
The Commission may fully or partially release these conditions as to all or any portion of the Property upon timely motion, and upon the provision of adequate assurance of satisfaction of these conditions by the Petitioner.

Status: HHFDC acknowledges this condition.

Should there be any questions or comments regarding this matter, please contact Stan S. Fujimoto, Project Manager, at 587-0541.

Attachments

c: Office of Planning, w/attachments County of Maui Department of Planning, w/attachments



SOURCE: USGS 1983 Prepared for: Housing Finance and Development Corporation Prepared by : PBR HAWAII A IGURE 5 REGIONAL LOCATION MAP w/surrounding land uses LAHAINA MASTER PLANNED PROJECT Master Plan EXHIBIT A

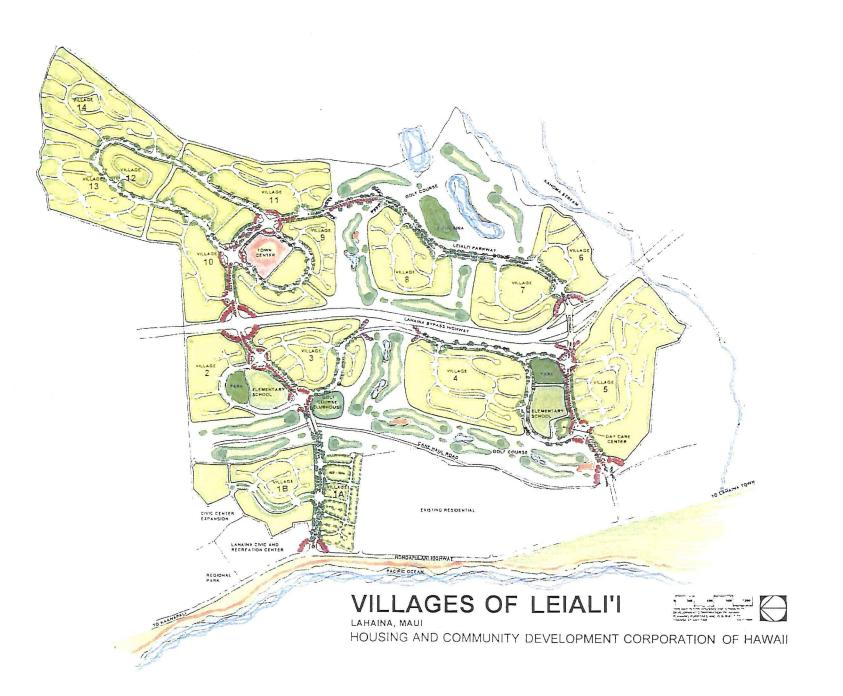
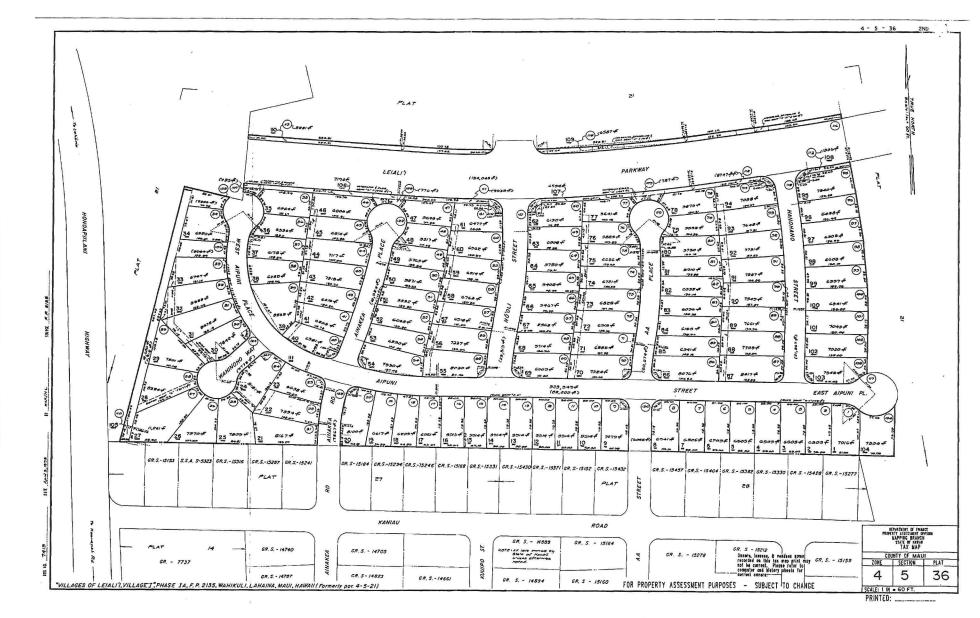


EXHIBIT A-1



VILLAGE 1A, VILLAGES OF LEIALI'I EXHIBIT A-2

379