Exhibit M

A Cultural Impact Assessment for the Proposed Kapa'a Highlands Phase II Kapa'a Ahupua'a, Kawaihau District, Kaua'i



A Cultural Impact Assessment for the Proposed Kapa`a Highlands Phase II, Kapa`a Ahupua`a, Kawaihau District, Kaua`i

TMK (4) 4-3-03:01

by

Nancy McMahon, M.A.

Prepared for Three Stooges LLC

By Exploration Associates, Ltd. May 2012

EAL 3-2600 Kaumualii Hwy 1300-306 T 808 639 6695 poipunan@me.com

TABLE OF CONTENTS

INTR	ODUCTION	2
	Scope of Work	2
	Methods	2
KAPA	λΆ	6
	Natural Setting	9
	Moʻolelo of Kapaʻa	10
	Place Names and Wahi Pana of Kapa'a	18
	Summary of the Mythological and Traditional Accounts of Kapa'a	1 22
	Early Post-Contact Period The Mahele Period	26
	The Late 1800s 20th Century History of Kapa'a	29
	Previous Archaeological and Cultural Studies of Kapa'a	33
RESL	JLTS OF COMMUNITY CONSULTATION	39
TRAD	DITIONAL RESOURCES/CULTURAL PRACTICES	42
SUM	MARY AND CONCLUSION	46
BIBLI	OGRAPHY	48
APPE	ENDIX	58

Exploration Associates Ltd.

LIST OF FIGURES

Figure 1. Tax Map Showing the Kapa'a Highlands Phase II		7
Figure 2. Aerial View of the Project Area Looking North	8	
Figure 3. Portion of 1872 Survey Map by James Gay, Showing Swamp Land Puna	ł in	23
Figure 4. Aerial View of Kapa'a, Kaua'i, looking west, circa 1933 (Bishop Mu Archives)	seum 31	
Figure 5. Hawai'i Territory Survey Map (lao 1914) of Kapa'a Section Showing Railroads and Camps	g Roads 32	S,
Figure 6. Historic Properties in Kapa'a Ahupua'a	37	
Figure 7. Cattle Grazing	40	
Figure 8. Goats (in the Distance) Grazing	40	
Figure 9. Solar Farm and Equipment Buildings	41	
Figure 10. Road Remnant with Cattle in Background	45	

LIST OF TABLES

Table 1. Place Names of Kapa'a	10
Table 2. Mahele Land Claims and Land Use of Kapa'a	25
Table 3. Heiau of Kapa'a	33
Table 4. Historic Properties in Kapa'a Ahupua'a	34

INTRODUCTION

Scope of Work

The following scope of work was agreed upon to fulfill the requirements of a cultural impact assessment, as outlined by the Office of Environmental Quality Control guidelines:

- Further background research with the goal of identifying traditional Hawaiian activities including gathering of plant, animal and other resources or agricultural pursuits as may be indicated in the historic record.
- 2) Examination of historical documents, Land Commission Awards, and historic maps, with the specific purpose of identifying traditional Hawaiian activities including gathering of plant, animal and other resources or agricultural pursuits as may be indicated in the historic record to develop a Cultural landscape background study,
- 3) A review of the existing archaeological information pertaining to the sites in the study area as they may allow us to reconstruct traditional land use activities and identify and describe the cultural resources, practices and beliefs associated with the parcel and identify present uses, if appropriate.
- 4) Conduct oral interviews with persons and agencies knowledgeable about the historic and traditional practices in the project area and region. This includes eight formal interviews and more informal interviews plus coordination with relevant community groups.
- 5) Preparation of a report on items 1-3 summarizing the information gathered related to traditional practices and land use. The report will assess the impact of the proposed action on the cultural practices and features identified.

Methods

1. Historic Research

Research was conducted to find historic maps at the Hawai'i State Survey Office, the State Historic Preservation Division library and the Kaua'i Historical Society. Historical research was conducted at the State Historic Preservation Division Library, the Hawai'i State Archives and the Bishop Museum where information on historic land use and past cultural traditions was sought. The Bishop Museum also provided historic photographs for

Exploration Associates Ltd.

the report. In an attempt to obtain more regional or local sources, historic documents were sought at the Kaua'i Historical Society, Kaua'i Museum and the Kapa'a Public Library.

2. Archaeological Review

The library at the Department of Land and Natural Resources, State Historic Preservation Division were used to obtain information regarding previous archaeological and cultural studies in the Kapa'a area. Previously identified archaeological sites are presented for each section separately and are discussed in the context of associated cultural traditions. A complete review of archaeological sites, including descriptions, *alnupua'a*, settlement patterns and archaeological constraints is available in a separate archaeological assessment document (McMahon 2012).

3. Identification of Knowledgeable Informants

Hawaiian organizations, community members and cultural and lineal descendants with lineal ties to the greater Kapa'a area were contacted to: (1) identify potential knowledgeable individuals with cultural expertise and knowledge of the project area and surrounding vicinity, and (2) identify cultural concerns and potential impacts relative to the project. An effort was made to locate informants who either grew up in the project area or who, in the past, used the area for cultural purposes. These included lifetime residents of Kapa'a Town, families with ties to the historic rice industries of Kapa'a and former employees of Lihue Plantation who may have lived in one of the residential camps near the study area. Other potential user groups were residents in the Kapa'a who have their roots in Kapa'a, and continue to utilize the makai areas for cultural reasons. In addition, informal talk-story with community members familiar with the study area is ongoing. The organizations consulted were the State Historic Preservation Division (SHPD), The Office of Hawaiian Affairs (OHA), the Kaua'i/Ni'ihau Islands Burial Council, the Royal Order of Kamehameha, Kaumuali'i Chapter, Kaua'i County Council, Kaua'i County Mayor, Kaua'i Health Heritage Coastal Corridor Committee, Kaua'i Historical Society, Kaua'i Historic Preservation Commission.

4. Interviews

Interviews were conducted for this assessment. Once the participant was identified, she/he was contacted and interviewed. Excerpts from the interview are used throughout this report, wherever applicable.

5. Report

This study documents relevant information on traditions and practices from the historic record as well as from contemporary oral sources. The report includes cultural and historic documentation of Kapa'a, a summary of archaeological studies, the results of

community consultation, and an assessment of traditional resources/traditional practices. The report is organized in such a way that reflects the effort of data and information gathering. This is the information used in the final assessment of Traditional Resources/Cultural Practices reported in the Conclusions Section IV and V.

Exploration Associates Ltd.

KAPA'A

The Kapa'a Highlands Phase II is located in Kapa'a, above the Kapa'a Bypass Road and adjacent to Kapa'a Middle School. The property is further identified by Kaua'i Tax Map Key No. (4) 4-3-03:01. The total acreage of the area is 163.125. (Figure 1 and 2).

The project area lies in the traditional *ahupua*'a of Kapa'a belongs' to the ancient district of Puna (now the district is more commonly called "Kawaihau"), one of five ancient districts on Kaua'i (King 1935: 228). Puna was the second largest district on Kaua'i, behind Kona, and extended from Kipu south of Lihu'e to Kamalomalo'o, just north of Kealia. For taxation, educational and judicial reasons, new districts were created in the 1840's. The Puna District, with the same boundaries became the Lihu'e District, named for an important town in that district. In 1878, by the act of King Kalakaua in securing a future name for the new Hui Kawaihau, created the new district of Kawaihau. This new district encompassed the *ahupua*'a ranging from Olohena on the south to Kilauea on the north. Subsequent alterations to district boundaries in the 1920's left Kawaihau with Olohena as its southernmost boundary and Moloa'a as its northernmost boundary (King 1935:222).

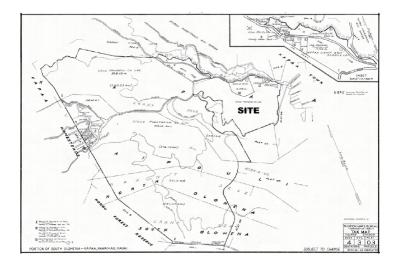


Figure 1. Tax Map Showing the Project Area for Kapaa Highlands Phase II.

Exploration Associates Ltd.



Figure 2. Aerial View of Project Area Looking North

CIA KAPAA HIGHLANDS

7

Natural Setting

The *ahupua'a* of Kapa'a, is located on the eastern side of the island of Kaua'i, in the old district or *moku* of Puna. Adjacent and to the north is the *ahupua'a* of Keālia, and to the south, Waipouli. Like other *ahupua'a* in Puna, Kapa'a is exposed to the northeast tradewinds and receives 40 to 50 inches of rain a year at the shore and considerably more precipitation inland. The area of the *ahupua'a* of Kapa'a, is approximately 6,394 acres (Gay 1872 R.M. 159, Commission of Boundaries Record, Kaua'i, vol.1, 1873:23; Commission of Boundaries Record, Kaua'i, vol.1, 1873:24) notes the paradox that Kapa'a "is one of the largest *ahupua'a* of the Puna District [of Kaua'i] and the most bereft of legends."

Alluvium, colluvium and terrigenous sediments resulting from the erosion of the primary island building events in Kaua'i history, the Waimea Canyon Volcanic Series and the Koloa Volcanic Series, are the major sources of sediment for the formation of Kaua'i's non-mountainous region, including Kapa'a (MacDonald and Abbott 1970:382-384). Kapa'a is located within the physiographic division known as the Līhu'e Plain (Armstrong 1973:30). During higher sea levels, terrigenous sediment accumulated further inland as streams released their sediment loads further inland from where the shoreline had encroached. Also, reefs grew with the rising sea level, and, as the sea receded, marine sediments were created and deposited on shore by the erosion of these reefs. Both of these processes were part of the formation of the Līhu'e Plain.

The soils of the project area reflect the original geologic sediments deposited and the erosional processes induced by climatic agents. Backshore of the sand berm in Kapa'a, are found sandy loams associated with the Mokuleia soil series (Foote et al. 1972:95). These soils consist of mostly recent alluvium deposited over coral sand and are typical of the eastern and northern coastal plains of Kaua'i. Behind Kapa'a Town and north of Moikeha Canal is found mixed fill. South of Moikeha Canal are Mokuleia clay loams, similar to the sandy loams fronting them. The soils found in the sand berm in Waipouli and Olohena are of the Lihue Series, which are characterized as well-drained soils derived from igneous material originating in Kapa'a's uplands (Foote et al. 1972:82).

Historically, these *ahupua'a* contained two prominent landscape features, a coastal plain with sand dunes and a large marsh. An 1872 map (Figure 2) by James Gay delineating the boundaries of Kapa'a and adjacent lands shows that much of the *makai* region was a "swamp" that extended from Waipouli into Kapa'a. This "swamp" appears to be the most prominent natural feature of the seaward end of Waipouli and Kapa'a. The *makai* areas of the *ahupua'a* can be characterized as fairly flat. Kapa'a has an irregularly-

Exploration Associates Ltd.

shaped gulches and small valleys in the uplands, through which small tributary streams run, including the Kapahi, Makaleha, Moalepe and Konohiki Streams. While some of these streams combine with other tributaries in neighboring Keālia to form Kapa'a Stream, which empties into the ocean at the northern border of the *alupua'a*, others flow directly into the marsh areas of Kapa'a and Waipouli (Handy and Handy 1972:394,423; Territorial Planning Board 1940:9).

Kapa'a Town areas is built on a sand berm with ocean on the *makai* side and marsh on the *mauka* side. The sand berm was probably slightly wider here than in other localities, but dry land was probably always at a premium.

Mo'olelo of Kapa'a

A brief overview of some of the better documented mythological and traditional accounts of Kapa'a is presented below and is followed by a brief summation of their import.

The Puna district of Kaua'i is well known for two legendary chiefs, Kawelo and Mö'īkeha. Kawelo is more closely associated with Wailua and Hanamā'ulu and Mö'īkeha is linked to Kapa'a. Mö'īkeha is understood to be the grandchild of Maweke, one of the principal genealogical lines from which Hawaiians today trace their ancestry (Beckwith 1970:352). Sometime between the eleventh and twelfth centuries marks the arrival of Maweke to the Hawaiian Islands. Mō'īkeha succeeds his older brother Kumuhonua as ruling chief during the time of Mailikūkahi. Kapa'a is mentioned in traditions concerning Kawelo (Kaweloleimākua), the *mo'o* Kalamainu'u and the origins of the *hina'i hinãlea* fish, and the story of Lonoikamakahiki (Fornander 1917:IV:318, 704-705; Rice 1923: 106-108; Thrum 1923: 123-135; Kamakau 1976:80).

1. Mō'īkeha

Kapa'a was the final home of the legendary chief Mõ'īkeha. Born at Waipi'o on the island of Hawai'i, Mõ'īkeha sailed to Kahiki (Tahiti), the home of his grandfather, Maweke, after a disastrous flood. On his return to Hawai'i, he settled at Kapa'a, Kaua'i. Kila, Mõ'īkeha's favorite of three sons by the Kaua'i chiefess Ho'oipoikamalani, was born at Kapa'a and was considered the most handsome man on the island. It was Kila who was sent by his father back to Kahiki to slay his old enemies and retrieve a foster son, the high chief La'amaikahiki (Handy and Handy 1972:424; Beckwith 1970:352-358; Kalākaua 1888:130-135; Fornander 1917:IV:160). Mõ'īkeha's love for Kapa'a is recalled in the 'olelo no'eau: Ka lulu o Mo'ikeha i ka laulã o Kapa'a "The calm of Mõ'īkeha in the breadth of Kapa'a " (Pukui 1983: 157).

The place "Lulu-o-Mō'īkeha" is described as being situated "near the landing and the school of Waimahanalua" (Akina 1913: 5). The landing in Kapa'a was known as the Makee Landing and was probably constructed in the late 1870s, along with the Makee sugar mill. Today, in place of the old Makee Landing is part of a

breakwater located on the north side of Moikeha Canal, near the present day Coral Reef Hotel (Bushnell et al. 2002:7).

In the Hawaiian newspaper Ku'oko'a published at the turn of the century, Akina (1913: 6) also tells the story of how Mô'īkeha's son, Kila stocks the Hawaiian Islands with the *akule, kawakawa* and 'opelu fish. When Kila travels to Kahiki, he seeks out his grandfather Maweke and explains that he is the child of Mô'īkeha. When Maweke asks Kila if Mô'īkeha is enjoying himself, Kila answers with the following chant of Puna, Kaua'i:

	-
My father enjoys the billowing clouds	I walea no ku'u makuakãne i ke ao
over Pöhaku-pili,	hoʻokanunu, iluna o Pöhakupili
The sticky and delicious poi,	I ka poi uouo ono ae no a,
With the fish brought from Puna,	Me ka i'a i na mai o ka Puna,
The broad-backed shrimp of Kapalua,	Ka opae hoainahanaha o Kapalua;
The dark-backed shrimp of Pohakuhapai,	Na opae kua hauli o Pohakuhapai,
The potent awa root of Maiakii,	Na puawa ona mai no o Maiakii,
The breadfruit laid in the embers at Makialo	Me ka ulu moelehu mai no o Makialo,
The large heavy taros of Keahapana	Me na kalo pehi hua o Keahapana,
The crooked surf of Makaiwa too	A i kekee nalu ae no hoi o Makaiwa,
The bending hither and thither of the reed and rush blossoms,	A i ke kahuli aku kahuli mai o ka pua uku me ka pua neki,
The swaying of the kalukalu Puna,	A i ka nu'a ae no o ke kalukalu o Puna, grasses of
The large, plump, private of my mothers,	A i na mea nui nepunepu no a ku'u mau parts makuahine
Of Ho'oipoikamalanai and Hinau-u,	O Hoʻoipoikamalanai me Hinau-u,
The sun that rises and sets,	A i ka la hiki ae no a napoo aku,
He enjoys himself on Kaua'i,	Walea ai no ka nohona ia Kaua'i,
All of Kaua'i is Mö'ikeha's	Ua puni a puni Kaua'i ia Mö'ikeha

Exploration Associates Ltd.

Maweke was delighted and when the boy is questioned as to his purpose, Kila tells his great grandfather he is seeking fish for his family. Maweke tells Kila to lead the fish back to his homeland. This is how Kila led the *akule, kawakawa* and *'öpelu* to Hawai'i (Fornander 1917:IV:162-163).

In another legend of Kila, Mö'ikeha sends his son to Tahiti to slay his enemies. Upon reaching Tahiti, Kila meets his father's aunt, Kanepohihi, in the form of a blind, supernatural rat. He introduces himself, sending his father Mö'ikeha's greetings. Kanepohihi asks of Mö'ikeha, and Kila responds:

He is indulging in ease in Kaua'i	I walea ia Kaua'i
Where the sun rises and sets again,	I ka lã hiki ae a pö iho
Where the surf of Makaiwa curves and	I ke kee a ka nalu o Makaiwa bends,
Where the sun comes up over	I ka hiki mai a ka la maluna
The kalukalu of Kewa;	O ke kalukalu o Kewa
The stretched out waters of Wailua,	O ka wai halau o Wailua
And the entrancing favors of my mother	O ka lealea o ka mai o kuu makuahine
Hoʻoipoikamalanai	O Hoʻoipoikamalanai
He will live and die in Kaua'i	O kahi noho no o Kaua'i a make
(Fornander 1916:IV:162-163)	

2. Ka'ililauokekoa the Chiefess of Kapa'a and the Lute Kanikawi

Waipouli and Kapa'a are mentioned in the legend of Ka'ililauokekoa, a chiefess of Kapa'a and granddaughter or daughter of Mö'ikeha. Thomas Thrum (1907: 83-84) relates that:

[Kaililauokekoa's] greatest desire was to play konane, a game somewhat resembling checkers, and to ride the curving surf of Makaiwa (*ke'eke'e nalu o Makaiwa*), a surf which breaks directly outside of Waipouli, Kapa'a. She passed the larger part of her time in this matter every day, and because of the continual kissing of her cheeks by the fine spray of the sea of Makaiwa, the bloom of her youth became attractive 'as a torch on high,' so unsurpassed was her personal charm.

In the Thrum (1923:123-135) version, Ka'ililauokekoa is seduced by the nose flute of Kauakahiali'i who is at the time residing in Wailua uka at a place called Pihanakalani. She travels up to Pihanakalani with her companion where she joins Kauakahiali'i as his wife. They are found by Mö'ikeha's people and taken down to Kapa'a where Kauakahiali'i is imprisoned. A boy named Kalukaluokewa takes pity on Kauakahiali'i and sneaks

through the *kalukalu* grass and the *ahuawa* rushes to bring the prisoner food and water. Meanwhile, Ka'ililauokekoa tells her parents of her calling by Kanikawi to the home of Kahalelehua at Pihanakalani and her encounter with Kauakahiali'i.

3. Kalukalu grass of Kapa'a

"Kūmoena kalukalu Kapa'a" or "Kapa'a is like the kalukalu mats" is a line from a chant recited by Lonoikamakahiki. Kalukalu is a sedge grass, apparently used for weaving mats (Fornander 1917:IV:318-319). Pukui (1983:187) associates the kalukalu with lovers in "ke kalukalu moe ipo o Kapa'a"; "the kalukalu of Kapa'a that sleeps with the lover." According to Wichman (1998:84), "a kalukalu mat was laid on the ground under a tree, covered with a thick pile of grass, and a second mat was thrown over that for a comfortable bed," thus the association with lovers. Kaua'i was famous for this peculiar grass, and it probably grew around the marshlands of Kapa'a. It is thought to be extinct now, but an old-time resident of the area recalled that it had edible roots, "somewhat like peanuts." Perhaps it was a famine food source (Kapa'a Elementary School 1933: VI).

4. Pāka'a and the wind gourd of La'amaomao (Keahiahi)

Kapa'a also figures prominently in the famous story of Pāka'a and the wind gourd of La'amaomao. Pāka'a was the son of Kuanu'uanu, a high-ranking retainer of the Big Island ruling chief Keawenuia'umi (the son and heir to the legendary chief 'Umi), and La'amaomao, the most beautiful woman of Kapa'a and member of a family of high status *kalnuna*. Kuanu'uanu left the island of Hawai'i, traveled throughout the other islands and finally settled on Kaua'i, at Kapa'a. It was there that he met and married La'amaomao, although he never revealed his background or high rank to her until the day a messenger arrived, calling Kuanu'uanu back to the court of Keawenuia'umi. By that time, La'amaomao was with child but Kuanu'uanu could not take her with him. He instructed her to name the child, if it turned out to be a boy, Pāka'a. Pāka'a was raised on the beach at Kapa'a by La'amaomao and her brother Ma'ilou, a bird snarer. He grew to be an intelligent young man and it is said he was the first to adapt the use of a sail to small fishing canoes. Although Pāka'a was told by his mother from a very young age that his father was Ma'ilou, he suspected otherwise. After constant questioning by Paka'a, La'amaomao told her son the truth about Kuanu'uanu.

Intent on seeking out his real father, Pāka'a prepared for the journey to Hawai'i Island. His mother presented him with a tightly covered gourd containing the bones of her grandmother, also named La'amaomao, the goddess of the winds. With the gourd and chants taught to him by his mother, Pāka'a could command the forces of all the winds in Hawai'i. While this story continues on at length about Pāka'a and his exploits on Hawai'i and later

Exploration Associates Ltd.

on Moloka'i, it will not be dwelt upon further here. It is important to note that several versions of this story do include the chants which give the traditional names of all the winds at all the districts on all the islands, preserving them for this and future generations (Nakuina 1990; Rice 1923:69-89; Beckwith 1970:86-87; Thrum 1923:53-67; Fornander 1918:V: 78-128).

Frederick Wichman (1998:84) writes that Pāka'a grew up on a headland named Keahiahi just south of Kapa'a River. Here, Pāka`a learned to catch *mālolo*, his favorite fish. After studying the ocean and devising his plan to fabricate a sail, Pāka'a wove a sail in the shape of a crab claw and tried it out on his uncle's canoe. One day, after going out to catch *mālolo*, he challenged the other fishermen to race to shore. He convinced them to fill his canoe with fish suggesting it was the only way he could truly claim the prize if he won:

The fishermen began paddling toward shore. They watched as Pāka'a paddled farther out to sea and began to fumble with a pole that had a mat tied to it. It looked so funny that they began to laugh, and soon they lost the rhythm of their own paddling. Suddenly Pāka'a's mast was up and the sail filled with wind. Pāka'a turned toward shore and shot past the astonished fishermen, landing on the beach far ahead of them. That night, Pāka'a, his mother, and his uncle had all the mālolo they could eat [Wichman 1998:85].

5. Kaweloleimakua

Kapa'a is also mentioned in traditions concerning Kawelo (Kaweloleimakua), Keililauokekoa (Moikeha's daughter, or granddaughter, dependent on differing versions of the tale), the *mo'o* or reptile Kalamainu'u and the origins of the *hina'i hinalea* or the fish trap used to catch the *hinalea* fish, and the story of Lonoikamakahiki (Fornander 1917, vol.4 pt.2:318, vol.4 pt.3:704-705; Rice 1923:106-108; Thrum 1923:123-135; Kamakau 1976:80).

6. Kanaka-Nunui-Moe-The Sleeping Giant

Frederick B. Wichman relates an account of Kaua'i's Sleeping Giant:

A long time ago, there was a giant living in Kawaihau among the low hills behind Kapa'a town. He was so tall he could see above the coconut trees. If he sat very still, it was easy to mistake him for one of the hills. Anyone who did not know him was afraid of his great size, fearing

the damage he might cause. However the people of Kawaihau loved him, for he was very friendly and went out of his way to be useful.

This giant was always careful where he stepped so that he would not injure anyone and he never destroyed taro patches or houses with a careless foot. When he wished to rest, he sat on one of the small hills above Kapa'a. The villagers were glad when this happened for his weight flattened the hilltop, making another plot of ground fit for cultivation.

"He is very helpful," the Kapa'a people said to astonished stranger who came to their land. "He does many things for us quickly that otherwise we could not do in many months."Wherever this giant stepped he left keep footprints and in these deep holes the people planted banana trees. The villagers threw leaves, taro peelings, and other vegetable rubbish into these holes. When compost had been formed, they planted banana sprouts. In this way, the people of Kapa'a always had ripe bananas to give to the giant, for banana was his favorite food.

The giant yawned very often, for he was always sleepy. The gust of wind from his mouth often knocked down houses and blew the grass thatch into the sea. The giant was always very apologetic whenever this happened and he quickly brought logs from the uplands to rebuild the fallen houses and gathered *pili* for the thatching.

He found it difficult to stay awake more than a hundred years at a time. When he could no longer fight against the drowsiness overpowering him, he would sleep using a small hill for a pillow. Because of this, the people called him Kanakanunui-moe, the sleeping giant.

When he slept, Nunui slept for hundreds of years while the winds blew dirt over him and seeds were dropped there by the birds. The gently showers sent by *Kahale-lehua*, goddess of the gentle rains, fed these seeds and forest grew up over the giant. When Nunui awoke and stretched, the people of Kapa'a fled in great fear, for what they had thought to be a hill had come alive.

One time, while Nunui was still awake, the high chief of Kawaihau wanted to build a large *heiau* to honor one of his gods. This was to be no ordinary temple. The chief wanted water-polished rocks for the walls and hard *koa* wood from Kokee for the framework of the god's house.

So the chief told the Kawaihau people what he wanted them to do. They must gather rocks from the golden brown waters of the Koke'e streams and

Exploration Associates Ltd.

cut *koa* trees on the edges of Waimea canyon, and gather *pili* grass that grew at Mana. "All this must be done in the turn of one moon," he ordered.

The unhappy people left their chief and silently returned to their village. The giant Nunui, stepping carefully among them, saw the long faces of the people.

"What is wrong?" he asked.

The Kapa'a villagers told him what they must do within the impossibly short time. "This cannot be done," the people said in low, sad voices. "How can we go to Kokee and bring back stones enough to build the walls in that time? And cut down the *koa* trees and bring the logs here and build the sacred house? And even if we do these things, who will cultivate our fields?"

Nunui smiled gently. "Tend to your fields," he said. "This work is nothing for me, and I'll gladly help you. Besides, it will give me something to do."

The giant went to Kokee and scooped up smooth, round boulders from the golden brown waters and brought them to Kapa'a. "Chief," he called to the astonished ruler, "show me where you wish to build this *heiau."*

The amazed chief pointed out the place set aside for the temple. Nunui placed the rocks to form a wall, fitting them so closely together that not even a mouse could squeeze between the cracks. Within a week, he had built a strong, thick, handsome wall around the sacred place.

Nunui returned to the edge of Waimea Canyon and cut down *koa* trees and trimmed them into the shaped he needed. He carried these back and made the framework of the house. He gathered *pili* grass form Wild and wrapped the stems into bundles, tied these bundles to the framework, and within half the time the chief had set, the *heiau* was finished.

Everyone was happy. The farmers had been able to keep up with their chores, the chief had his *heiau*, and Nunui had something to do. There was even time enough a celebration. The chief ordered all his people to gather bananas and to pound sweet potatoes and taro into poi. Some people hurried to slaughter pigs and dogs to be cooked in the *imu*, while other paddled out to sea to fill their canoes with fish and sent their wives to gather seaweed and *opihi* from the reef. At last, enough food for everyone was ready, and the chief, the villagers, and Nunui sat down before the overflowing bowls and platters.

"Eat," said the chief to Nunui. "After the work you have done, you must be hungry."

The giant ate all the food that had been put before him. When he was through, his stomach bulged and he was very sleepy. He chose a comfortable hill just a short distance above Kapa'a town. Nunui stretched a last time, lay down along the top of the hill, and soon was sound asleep.

As he slept through the years, the winds blew dirt over him and the birds brought seeds. Ka-hale-lehua, goddess of the gentle rains, sent showers to water the plants that now covered the giant.

So Kanaka-nunui-moe sleeps and sleeps and has come to resemble a long hill with a lump at one end where his nose is and lumps at the other ends where his feet are. He no long looks like a living being, but one day, perhaps soon, his eyes will open, he'll yawn and stretch his arms, and sit up. [Wichman 1985:13-16]

7. Lepeamoa

In the Legend of "Lepeamoa (The Chicken Girl of Palama)" (Thrum 1923:177) is a reference to a fantastic battle at Kapa'a between Lepeamoa's brother, the hero Kauilani and a supernatural kupua called Akuapehuale ("god of swollen billows"):

Kauilani struck him a heavy blow and the spear leaped again and again upon him, till he rolled into a mountain stream at a place called Kapa'a, out of which he crawled, almost drowned. Then he was driven along even to the image houses, where a fierce battle took place, in which the wooden images took part, many of them being torn to pieces by the teeth of Akuapehuale.

8. Palila and Ka`ea

High in the *mauka* region of Kapa'a in the Makaleha mountains at a place called Ka'ea, is reported to be the supernatural banana grove of the Kaua'i *kupua* or demigod Palila, grandson of Hina (Handy and Handy 1972:424). Joseph Akina for *Kieoko 'a* Newspaper in 1913 describes Palila's banana grove:

The stalk could hardly be surrounded by two men, and was about 35 feet high from the soil to the lowest petiole. The length of the cluster from stem to lowest end of the bunch of bananas was about $1^{3}/4$ fathoms long (one *anana* and one *muku*). There were only two bananas on each about 4'/2 inches around the middle. There were just two bananas, one on the east side and one on the west, each about a foot or more in length. The one on the east side was tartish, like a *waiawi* (Spanish guava) in taste and the one on the west was practically tasteless. The diameter of the end of the fruit stem of this banana seemed to be about 11/2 feet. This kind of banana plant and its fruit seemed almost supernatural... (Akina, 1913:5).

Exploration Associates Ltd.

CIA KAPAA HIGHLANDS

9. Winds

The winds of Kapa'a and Waipouli are named in the *mo'olelo* of Kuapaka'a and these include the *kehau* for Kapa'a, the *ho'olua* for Makaiwa and the *inuwai* for Waipouli (Fornander 1917:IV:96). A *kama'āina* interviewed for the 50th anniversary book of Kapa'a School in 1933 (p. 28) identified the winds of Kapa'a:

...Some persons call the wind MAKANI LIHUE: That is, those who live here in Kapa'a, because the wind comes from Lihue. The wind we had on Jan. 30 was really, MAKANI LIHUE. The wind that comes from Hanalei is called MAKANI KIU which means, a very cold wind. The wind that comes from the northeast—(tradewind) is called MAKANI HOOLUA. This is the plant destroying wind...

Place Names and Wahi Pana of Kapa'a

Place names and *wahi pana* ("legendary place") (Pukui and Elbert 1986:377) are an integral part of Hawaiian culture. "In Hawaiian culture, if a particular spot is given a name, it is because an event occurred there which has meaning for the people of that time" (McGuire 2000:17). The *wahi pana* were then passed on through language and the oral tradition, thus preserving the unique significance of the place. Hawaiians named all sorts of objects and places, points of interest that may have gone unnoticed by persons of other cultural backgrounds.

Hawaiians named taro patches, rocks and trees that represented deities and ancestors, sites of houses and *heiau* (places of worship), canoe landings, fishing stations in the sea, resting places in the forests, and the tiniest spots where miraculous or interesting events are believed to have taken place. (Pukui et al. 1974:x)

The following is a list of place names for Kapa'a, mentioned in this report. This list should by no means be considered complete. Place names were gathered from traditional literature (*mo'olelo*, chants), historical sources, maps and the Māhele records. Almost all of the *'ili* names were taken from Land Commision Award records. Sadly, none of these *'ili* names were documented on historic maps researched for this project, and their meanings and cultural associations appear to be lost and forgotten.

Place Names of Hawai'i (Pukui et al. 1974) was used as the primary source for all place name translations. Where there were no known translations, a literal translation of the place name was sometimes made using the *Hawaiian Dictionary* (Pukui and Elbert 1986). The intent of the author is merely to present the available information and let the reader come to his/her own conclusions.

An attempt was made to include the proper diacritical marks for all known and generally accepted translations of place names. Making incorrect assumptions about the pronunciation and where to place the diacritical marks in a name can entirely change the meaning of a name, (e.g. $p\bar{u}'\bar{a}'\bar{a}$: "scattered; to flee in disorder and fright"; *pua'a*: "pig, pork"). Therefore, in cases where the pronunciation of a name was uncertain, diacritical marks were not used and no attempt was made to translate the name. In some cases, cultural relationships were made based on the literal translation of the root word.

One of the beauties of the Hawaiian language is the dualism in names and the double meanings—the literal meaning and the *kaona* or hidden meaning. It should be remembered that the true significance of a place name lies only with the people who use them and know their history.

The following abbreviations are used throughout the Place Names section for ease and efficiency. (Refer to the References section for complete citations.)

LCA=Land Commission Award

PE=Hawaiian Dictionary by Pukui and Elbert, 1986

PEM=Place Names of Hawai'i by Pukui, Elbert and Mookini, 1974

Table 1 Place Names of Kapa'a.

Name	Meaning	Reference	
Ароро	Land division, possibly 'ili in Kapa'a, pali, Literally "tomorrow"?	(LCA #10907/#8343) Soehren (2002:265)	
Awawaloa	The name of a land division, possibly an 'ili in Kapa'a in which lo'i were cultivated meaning - long valley, gulch, ravine.	(LCA #8843/#8837), (Soehren, 2002:265)	
Hahanui /Kahanui	The name of an 'ili in Kapa'a where lo'i were claimed pali, stream, Lobelia plant?	(LCA #10564/#3554/#3599), (Soehren, 2002:265)	
Ноа	Pali, Literally "Friend"?	(LCA#3638:1) (Soehren, 2002:265)	
Hoʻopiʻi	Wailele, Literally "To cause to rise?"	(Soehren, 2002:265)	
Humu'ula	Pu'u, Literally "Jasper stone?"	(LCA #8247) (Soehren, 2002:265)	
Kahana	The name of a land, possibly an 'ili in Kapa'a where uncultivated lo'i were claimed Literally, "cutting"	(LCA 3971). (PEM: 63), (Soehren, 2002:265)	

Exploration Associates Ltd.

Name	Meaning	Reference	
Kaiakea/Kaikea	Name of area encompassing Kuahiahi Point. "Kaikea: White sea foam, especially as washed up on a beach: ka'ike'a: Station of the cross (Catholic); procession of the cross"	(PE:116).	
Kalolo/Kaloko	The name of a village or houselot in Kapa'a Ahupua'a Kauhale, kula, Literally, "the pond", " liquor"	(LCA#3638, #8843), (Soehren, 2002:265)	
Kaloloku	Name of swamp in back of Kapa'a and Waipouli		
Kamahuna	Pu'u	(Soehren, 2002:265)	
Kamali'i	Ridge, Literally "Children"	(Soehren, 2002:265)	
Kapa'a	Ahupua'a name, Literally "solid" or "the closing"	(Wichman, 1988:84 and Soehren, 2002:265)	
Kapahi	Village, stream, Literally "the Knife"	(Soehren, 2002:265)	
Kapeku	Lo'i, Literally "the Kick"	LCA# 8837, (Soehren, 2002:265)	
Kaulolo	Kauhale	LCA# 3638, (Soehren, 2002:265)	
Kehau	Name of wind of Kapa'a	(Fornander, 1918:V:96, 97)	
Keiwa	Ridge, boundary point, Literally "The ninth"	(Soehren, 2002:265)	
Koalua	Surf, Literally "Two coral heads",	Finney 1959, (Soehren, 2002:265)	
Kolehaka	Pali,	LCA#3971/#3243 (Soehren, 2002:265)	
Kolokolo	Name of deep fresh water pond, Literally "Soap Plant"	Wichman (1988:84)	
Kolouna	Pali,	LCA# 8247, (Soehren, 2002:265)	
Kuahiahi/Kaahiahi	Name of rocky headland at north end of Kapa'a Ahupua'a;		
Kuahiahi/Keahiahi	Location of first Kapa'a School (1883-1908); location of former heiau called Kuahiahi, place where the legendary figure Paka'a, keeper of the wind gourd of La'amaomao, grew up and fished Literally "twilight"	(PEM 211 :216) ; (Wichman 1998 : 85)	
Kupali'i	Name of a pond in Puna district famed in chant for the rustling of the manienie grass	(PEM: 211-216)	

Name	Meaning	Reference
Kupanihi	The name of a pond in the Puna district associated with Kaeo, Kaumuali'i's older brother, ili, kauhale, Name of fishpond and land in Kapa'a claimed	(PEM:216); in LCA #3971/#3243, (Soehren, 2002:265)
Maeleele	The name of a land division, possibly an 'ili in Kapa'a in which lo'i Literally "Numb" were cultivated,	(LCA #3638), (Soehren, 2002:265)
Makaleha	Pu'u, boundary point, Eyes looking about as in wonder and admiration,	Boundary Commission, (Soehren, 2002:265)
Makanalimu	Place, heiau, Literally "Gift of seaweed"	PEM:141
Makea	'Auwai, Literally "fallow land"	LCA# 3599/#3554 (Soehren, 2002:265)
Moalepe/Moalepi Hill in the mauka region of Keālia (HAS, Interior Dept., Land, June 23 1862); land division, stream possibl an 'ili in mauka region of Kapa'a		LCA #8247 (Soehren, 2002:265)
Moikeha Canal	Canal which is traversed by two plantation era railroads near the present day Kapa'a Public Library and the Coral Reef Hotel	
Naele	Pali, Literally "swamp, big"	LCA #8837, (Soehren, 2002:265)
Paikahawai	ʻili,	(Soehren, 2002:265)
Pohakiikii	Pu'u, Tilted stone,	(Soehren, 2002:265)
Pohakupili	Pu'u, boundary point, Literally " joined stone",	(Soehren, 2002:265)
Poo	Surf, Literally "Head"	Finney 1959, (Soehren, 2002:265)
Pueo	Pali, Literally "owl",	LCA# 8843, (Soehren, 2002:265)
Puhi	The name of a village or household in Kapa'a Ahupua'a, Kauhale, pond, Literally "eel",	LCA #3554/#3599, (Soehren, 2002:265)
Puohomaka	Pali,	LCA# 8837, (Soehren, 2002:265)
Pupukai	Pali,	LCA# 3638, (Soehren, 2002:265)
Puu Ekeeke	Pali,	LCA# 8837, (Soehren, 2002:265)
Puu Lauii	Pu'u, boundary point, Laui'i fern hill,	Boundary Commission,(Soehren, 2002:265)
Ulakiu	Ku,	LCA# 8837, (Soehren, 2002:265)
Ulukiu	Name of a houselot or village in Kapa'a	(LCA #8837

Exploration Associates Ltd.

Name	Meaning	Reference
Waika'ea	Canal and boat ramp in Kapa'a adjacent to the present day Pono Kai Resort, ditch,	(Clark 2002:374), (Soehren, 2002:265)
Waikaeee	A place described as being located in the uplands near Nounou	(PEM Placenames, Ku'oko'a, May 2, 1913)
Waileia	Rock, boundary point, Literally "Abundant Water"	Boundary Commission, (Soehren, 2002:265)
Waimahanalua	Name of a stream and school located near the old Makee The name mahanalua suggests the stream was forked and fed by multiple streams which could well be the case since the backlands of Kapa'a were swamplands fed by many streams. near the present day Moikeha Canal.	(PEM Placenames, Ku'oko'a May 9, 1913).
Waitala	"local" name used to refer to Waika 'ea Canal	(T. Sokei, July 28, 2003 in Bushnell et.al. 2004)

Summary of the Mythological and Traditional accounts of Kapa'a

A survey of traditional mythological literature shows Kapa'a prominently associated with some of the most famous legendary and historical figures including Maui, Kawelo, Mo'ikeha, Maweke, Palila, Paka'a and Kanaka Nunui Moe. What few specific references there are suggest that high status habitation was focused near the coast with less intensive utilization of the uplands which were regarded as wild places. The most notable feature of the traditional accounts are the references to grasses and sedges (*Kalukalu* grass and *Ahuawa* rushes) which undoubtedly reflects in part the natural marsh lands near the coast but may also reflect transformation of the landscape through a denudation of trees by the activities of a relatively dense population harvesting slow growing trees for firewood and construction materials over many centuries.

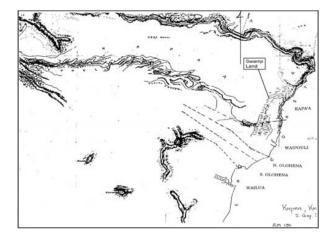


Figure 3. Portion of 1872 Survey Map by James Gay, Showing Swamp Land in Puna

Early Post-Contact Period

Very few recorded observations exist for this period in Kapa'a's history. George Vancouver (1798:2:221-223) examined the east coast of the island from his ship in 1793 and stated that it was the "most fertile and pleasant district of the island..." However, he did not anchor nor go ashore there due to inhospitable ocean conditions.

Kiaimakani stands out as a particularly interesting Hawaiian chief in the early postcontact history of Waipouli. In 1824, the brig, "Pride of Hawaii," owned by Liholiho (Kamehameha II), ran aground in Hanalei Bay. Hiram Bingham (1847:221-222) recorded the efforts of a great crowd of Hawaiians to pull the vessel to shore for salvage:

Kiaimakani passed up and down through the different ranks, and from place to place, repeatedly sung out with prolonged notes, and trumpet tongue... 'be quiet - shut up the voice.' To which the people responded...'say nothing,' as a continuance of the prohibition to which they were ready to assent when they should come to the tug. Between the trumpet notes, the old chieftain, with

CIA KAPAA HIGHLANDS

Exploration Associates Ltd.

the natural tones and inflections, instructed them to grasp the ropes firmly, rise together at the signal, and leaning inland, to look and draw straight forward, without looking backwards toward the vessel. They being thus marshalled and instructed, remained quiet for some minutes, upon their hams.

The salvage efforts ultimately failed and the brig was lost. Bingham's account vividly suggests the force of personality of the chief and further betokens an authority and stature that may have been founded upon the traditional prestige of his domain, Waipouli.

Kiaimakani appears in Samuel Kamakau's account (1961:267) of the 1824 rebellion of the chiefs of Kaua'i upon the death of Kaumuali'i. Kalanimoku, representative of Kamehameha II, had called a council of the Kaua'i chiefs at Waimea during which he announced

"The lands shall continue as they now stand. Our son, Kahala-i'a, shall be ruler over you." A blind chief of Waipouli in Puna, named Ki'ai-makani, said, "That is not right; the land should be put together and re-divided because we have a new rule," but Ka-lani-moku would not consent to this.

After some Kaua'i chiefs, including Kiaimakani, rebelled against the imposed decrees:

On August 8 [1824] the battle of Wahiawa was fought close to Hanapepe. The Hawaii men were at Hanapepe, the Kauai forces at Wahiawa, where a fort had been hastily erected and a single cannon (named Humehume) mounted as a feeble attempt to hold back the enemy...Large numbers of Kauai soldiers had gathered on the battleground, but they were unarmed save with wooden spears, digging sticks, and javelins...No one was killed on the field, but as they took to flight they were pursued and slain. So Kia'imakani, Na-ke'u, and their followers met death [Kamakau 1961: 268].

Kamakau's singling out of Kiaimakani for special mention reinforces the impression that the chief and his *ahupua'a* may have shared a traditional prestige.

In 1840, Peale and Rich, with Charles Wilkes' United States Exploring Expedition, traversed the coastline there on horseback heading north from Wailua:

The country on the way is of the same character as that already seen. They passed the small villages of Kuapau, Keālia, Anehola, Mowaa, and Kauharaki, situated at the mouths of the mountain streams, which were closed with similar sand-bars to those already described. These bars afforded places to cross at, though requiring great precaution when on horseback. The streams above the bars were in most cases deep, wide, and navigable a few miles for canoes. Besides the sugarcane, taro, &c., some good fields of rice were seen. The country may be called open; it is covered

with grass forming excellent pasture-grounds, and abounds in plover and turnstones, scattered in small flocks [Wilkes 1845:69].

James Jarves (1844:157), who tracked much of the same route as Peale and Rich, noted "nothing of particular interest is met with on the road, until arriving at Anahola."

The Mahele Period

The Organic Acts of 1845 and 1846 initiated the process of the Mahele, which introduced private property into Hawaiian society. It is through information garnered from records for Land Commission Awards (LCAs) generated during the Mahele that specific documentation of traditional life in Kapa'a come to light.

Table 2. Mahele Land Claims and Land Use of Kapa'a

LCA Number	Ahupua'a	Claimant	´lli of the Ahupua'a	Land Use	Number of 'Āpana
3243 (See 3971)	Kapa'a	Honolii, Ioane	Kahana, Kupanihi Village	6 <i>loʻi</i> (uncult), house lot	2 (2 acres, 1 rood, 1 ord)
3554	Kapa'a	Keo	Kahanui Puhi Vil- lage	15 <i>loʻi</i> , house lot	2 (7 acres, 1 rood, 17 rods)
3638	Kapa'a	Huluili	Maeleele Ka- loko Village	12-15 <i>loʻi,</i> house lot	2 (5 acres, 1 rood, 19 rods)
8247	Kapa'a	Ehu	Moalepe / Noalepe	20 <i>loʻi</i> ,	1 (3 roods)
8837	Kapa'a	Kamapaa	Ulukiu lalo Awawaloa Ulu- kiu	3 <i>lo'i</i> , 2 <i>lo'i</i> , house lot	1 (2 acres, 2 roods, 27 rods)
8843	Kapa'a	Kiau	Apopo Ka- lolo Village	6 (5) <i>lo'i</i> and <i>kula</i> , house lot	2 (2.75 acres, 3 rods)
10564	Kapa'a	Oleloa, Daniel	Hikinui farm	fishpond, 10 loʻi	

Exploration Associates Ltd.

Kapa'a Land Commission Awards

Documents relating to Land Commission Awards (*kuleana*) during this period show, surprisingly, that only six individuals were awarded *kuleana* parcels in the relatively large *ahupua'a* of Kapa'a. Five of the six received multiple parcels and show characteristic similarities. They are Keo (LCA #3554, 3599), Kiau (#8843), Kamapaa (#8837), Ioane Honolii (#3971), and Huluili (#3638) (See Table 1). All five had *lo'i* on the *mauka* side of the lowland swamp area, sometimes extending a short distance up into small, shallow gulches and valleys. Each also had a separate house lot located on the *makai* side of the swamp, adjacent to the beach.

Interestingly, the residential "village" of Kapa'a did not exist as a single entity, but was a series of small settlements or compounds that stretched along the shoreline of the *ahupua'a* and included (south to north) Kupanihi (Makahaikupanihi), Kalolo (Kaulolo), Puhi, and Ulukiu. The sixth individual, Ehu (#8247), was the only person to be awarded a single parcel in the upland area of Kapa'a at Moalepe valley, approximately five miles from the shore. In 1848, when Ehu made his claim, he was the only one living there. A few years later, according to Honoli'i's testimony to support Ehu's claim, "There are no houses and no people now living on the land. Ehu found himself lonely there, all his neighbors having either died or left the land. Ehu now lives in Wailua." Ehu may have been the last person to live at and cultivate in the traditional way the far *mauka* region of Kapa'a.

A check of the Foreign Testimony (F.T) for *Kuleana* Claims to Quiet Land Titles in the Hawaiian Islands (1848-50) reveals the names of three 'auwai in Kapa'a. Cross-referencing this information with various maps gives a general indication of their location: Makahaikupanihi, along the southern border near the shore and the settlement in Waipouli; Makea, near the current Kapa'a Public Library on the mauka side of Kūhiō Highway; and Kapa'a, probably along the current Kanaele Road.

There were no kuleana claims found within the project area.

The Late 1800s

CIA KAPAA HIGHLANDS

In 1849, a son of Wai'oli missionaries, William P. Alexander, recorded a trip he took around Kaua'i. Although, he focuses on the larger mission settlements like Koloa and Hanalei, he does mention Kapa'a:

A few miles from Wailua, near Kapa'a, we passed the wreck of a schooner on the beach, which once belonged to Capt. Bernard. It was driven in a gale over

the reef, and up on the beach, where it now lies. A few miles further we arrived at Kealia. We had some difficulty crossing the river at this place, owing to the restiveness of our horses. The country here near the shore was rather uninviting, except the valley which always contained streams of water (Alexander, 1991: 123).

In later years, the notorious Kapa'a reef was to become the location of many shipwrecks particularly once a landing was built there in the 1880s.

Although most of the historic record documents for Kaua'i in this period revolve around missionary activities and the missions themselves, there was indication that the Kapa'a area was being considered for new sugar cane experiments, similar to those occurring in Koloa. In a historic move, Ladd and Company received a 50 year lease on land in Koloa from Kamehameha III and Kaua'i Governor Kaikio'ewa of Kaua'i. The terms of the lease allowed the new sugar company "the right of someone other than a chief to control land" and had profound effects on "traditional notions of land tenure dominated by the chiefly hierarchy" (Donohugh, 2001: 88). In 1837, a very similar lease with similar terms was granted to Wilama Ferani, a merchant and U.S. citizen based in Honolulu (Hawai'i State Archives, Interior Dept., Letters, Aug. 1837). The lease was granted by Kauikeaouli or Kamehameha III for the lands of Kapa'a, Kealia and Waipouli for twenty years for the following purpose:

...for the cultivation of sugar cane and anything else that may grow on said land, with all of the right for some place to graze animals, and the forest land above to the top of the mountains and the people who are living on said lands, it is to them whether they stay or not, and if they stay, it shall be as follows: They may cultivate the land according to the instructions of Wilama Ferani and his heirs and those he may designate under him... (Hawai`i State Archives, Interior Dept., Letters, Aug. 1837).

Unlike Ladd & Company which eventually became the Koloa Sugar

Company, there is no further reference to Wilama Ferani and his lease for lands in Kapa'a, Kealia and Waipouli. In a brief search for information on Honolulu merchant, Wilama Ferani, nothing was found. It is thought that perhaps Wilama Ferani may be another name for William French, a well known Honolulu merchant who is documented as having experimented with grinding sugar cane in Waimea, Kaua'i at about the same time the 1837 lease for lands in Kapa'a, Kealia and Waipouli was signed (Joesting, 1984: 152).

The sugar industry came to the Kapa'a region in 1877 with the establishment of the Makee Sugar Company and subsequent construction of a mill near the north end of the present town. Cane was cultivated mainly in the upland areas on former *kula* lands. The first crop was planted by the *Hui* Kawaihau, a group composed of associates of King

Exploration Associates Ltd.

David Kalākaua. The king threw much of his political and economic power behind the project to ensure its success (Dole 1929:8-15). The Hui Kawaihau was originally a choral society begun in Honolulu whose membership consisted of many prominent names, both Hawaiian and haole. It was Kalakaua's thought that the Hui members could join forces with Makee, who had previous sugar plantation experience on Maui, to establish a successful sugar corporation on the east side of Kaua'i. Captain Makee was given land in Kapa'a to build a mill and he agreed to grind cane grown by Hui members. Kalakaua declared the land between Wailua and Moloa'a, the Kawaihau District, a fifth district and for four years the Hui attempted to grow sugar cane at Kapahi, on the plateau lands above Kapa'a. After a fire destroyed almost one half of the Hui's second crop of cane and the untimely death of one of their principal advocates, Captain James Makee, the Hui began to disperse and property and leasehold rights passed on to Makee's son-in-law and new Makee Plantation owner, Colonel Z. S. Spalding (Dole, 1916: 14). As part of the infrastructure of the new plantation, a sugar mill was erected and the Makee Landing was built in Kapa'a during the early years of the Makee Sugar Plantation. Following Captain Makee's death, Colonel Spalding took control of the Plantation and in 1885 moved the mill to Kealia (Cook, 1999: 51). The deteriorating stone smokestack and landing were still there well into the 1900s (Damon, 1931:359).

A train line went inland from Kapa'a Town from the coast along the present Lehua Street alignment heading south behind Kapa'a Town. This railroad line skirts the rice lands behind Kapa'a Town. Another branch ran between Hauaala and Hundley Roads and the branch from behind Kapa'a Town joined the Hauaala/Hundley railroad alignment where the proposed corridors for this project join the present Kūhiō Highway. The train line continued north to the Keālia (Kapa'a) River. Chinese rice farmers had begun to cultivate the lowlands of Kapa'a with increasing success about this same time. Several Hawaiian *kuleana* owners leased or sold outright their parcels *mauka* of the swampland to rice cultivators. Concurrently, the economic activity as a result of the rice and sugar cultivation sparked interest in the house lot *kuleana* on the *makai* side of the marsh for increasing commercial and residential development (Lai 1985:148-161). This land was drained and used for cane in the early 20th century before more recent urbanization of the area.

Narrow wagon roads gave way to macadamized roads in the early part of the 20th century. This new road was called the Kaua'i Belt Road and parts of it are thought to have followed the "Old Government Road" (Cook, 1999). In Kapa'a, the present day Kuhio Highway probably follows the same route as the original Government Road and subsequent Kaua'i Belt Road. The location of the *kuleana* awards in Kapa'a indicates that the majority of the house lots were situated along the Government Road. LCA 3243 names a "road" as one of its boundaries.

20th Century History of Kapa'a

In the early 1900s, government lands were auctioned off as town lots in Kapa'a Town to help with the burgeoning plantation population. Many of these lots were purchased by Portuguese and Japanese laborers who had fulfilled their contract duties with Makee Plantation. One *kama'āina* interviewed for a previous project in Kapa'a mentioned that in the 1930s and 1940s, the area north of Mo'ikeha Canal in Kapa'a was mostly settled by Portuguese families (W. Kaneakua in Bushnell et al. 2002:28). The Japanese were also very prominent in the 1920s and 1930s, largely replacing the Chinese merchants of the turn of the century in the Kapa'a business sector.

Though most of the large plantation camps were located in neighboring Keālia, there were a few in Kapa'a. Many people consulted had clear memories of the plantation camps in Kapa'a: a fairly large camp located just behind Kapa'a Town and three smaller camps located in the hills above Kapa'a. The large camp, Pueo Camp (Figure 6), was located adjacent to the intersection where the current Kapa'a Bypass Road turns off of Olohena Road (Interview w/ A. Paik, 5/14/03 in Bushnell et. al. 2004). One Kapa'a resident who grew up in Pueo Camp remembers the camp being quite large with between 75 and 100 people, mostly single Filipino and Chinese men with some Japanese families and a few Hawaiian and Portuguese families Pueo Camp is thought to be a fairly early Makee Plantation Sugar Camp built strategically adjacent to the railroad tracks which accessed the sugar fields in the upland areas of Kapa'a. Though no one consulted knew the date Pueo Camp was established, the oldest of our informants, Mrs. Alice Paik, born in 1912, knew the camp was there before she was born (Interview w/ A. Paik, 5/14/03in Bushnell et. al. 2004). Pueo camp was destroyed sometime in the 1950s. The other three camps located in the hills adjacent to or just off of Olohena Road were considerably smaller than Pueo Camp. These consisted of Stable Camp, 35 Camp and 18 Camp (See Figure 6). Two other camps in the Kapa'a/Waipouli area were also mentioned. Aguiar camp was a residential camp for employees of the pineapple industry, and Mundon Camp was thought to be a residential camp for Lihue Plantation workers (Interview w/G. Hiyane, 5/14/03 in Bushnell et. al. 2004).

Pineapple became the next largest commercial enterprise in the region. In 1913, Hawaiian Canneries opened in Kapa'a at the site now occupied by Pono Kai Resort (Cook 1999:56; Figure 6). The Kapa'a Cannery provided employment for many Kapa'a residents and many of the informants for this project mentioned having worked in the cannery during some time of their lives. By 1960, 3400 acres were in pineapple and there were 250 full time employees and 1000 seasonal employees for the Kapa'a Cannery. However, in 1962, Hawaiian Canneries went out of business due to competition from third world countries.

Exploration Associates Ltd.

The Ahukini Terminal & Railway Company was formed in 1920 to establish a railroad to connect Anahola, Keālia and Kapa'a to Ahukini Landing at Hanamā'ulu and to "provide relatively cheap freight rates for the carriage of plantation sugar to a terminal outlet" (Condé and Best 1973:185). This company was responsible for extending the Makee Sugar Company railroad line from the Makee Landing [formerly located near the present day Coral Reef Hotel] to the Ahukini Landing at Hanamā'ulu Bay. This railroad line traversed near much of the study area (Figures 4 & 5) and was in use from 1921, through the take-over by Lihue Plantation Company in 1934 and until Lihue Plantation converted from railroad transport to trucking in the late 1950s.

Lihue Plantation was the last plantation in Hawai'i to convert from railroad transport to trucking (Condé and Best 1973: 167). In 1955, reports came out on the dredging for coral proposed for the reef fronting Kapa'a Beach Park (*Garden Island Newspaper*, September 21, 1955). This coral was to be used for building plantation roads. The dredging was later blamed for accelerated erosion along Kapa'a Beach (*Garden Island Newspaper*, October 30, 1963). Today, there are several sea walls along the Kapa'a Beach Park to check erosion. Old time residents claim the sandy beach at Kapa'a was once much more extensive than it is now. "By 1957 the company was salvaging a part of their plantation road, which was being supplanted by roads laid out for the most part on or close to the old rail bed" (Condé and Best 1973: 167). By 1959, the plantation had completely converted over to trucking.

Severe floods in Kapa'a in 1940 led to the dredging and construction of the Waikaea and Moikeha Canals sometime in the 1940s (Territorial Planning Board 1940:7). Although the Waikaea Canal, bordering the Kapa'a Pineapple Cannery, had been proposed as early as 1923, nothing was constructed until after the floods (Bureau of Land Conveyances, Grant 8248). A Master Plan for Kapa'a, published in 1940, asks the Territorial Legislature for funds to be set aside for the completion of a drainage canal and for filling *makai* and *mauka* of the canal (Territorial Planning Board 1940:7). In 1955, reports came out on the dredging for coral proposed for the reef fronting Kapa'a Beach Park (*Garden Island Newspaper*, September 21, 1955). The coral was to be used for building plantation roads. This dredging was later blamed for accelerated erosion along Kapa'a Beach (Garden Island Newspaper, October 30, 1963).

Today, there are several sea walls along the Kapa'a Beach Park to check erosion. Old time residents claim the sandy beach in Kapa'a was once much more extensive than it is now (Bushnell et al. 2002).

Many of the plantation workers bought property of their own and moved out of plantation camps. The plantation camps which bordered Kahio Highway were disbanded in the 1980s. The Lihue Plantation began to phase out in the last part of the 20th century. Kapa'a Town suffered after the closing of the Kapa'a Cannery, however the growing tourist industry helped to ease the economic affects of the Cannery's closing.



Figure 4. Aerial View of Kapa'a, Kaua'i, looking west, circa 1933 (Bishop Museum Archives)

Exploration Associates Ltd.

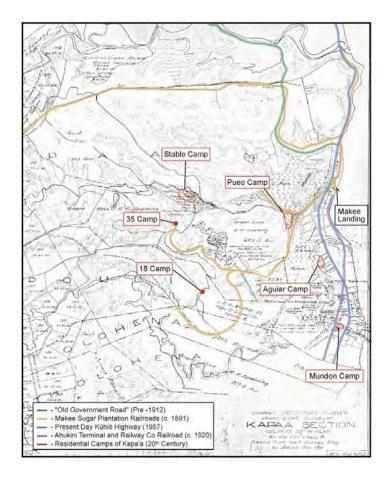


Figure 5. Hawai'i Territory Survey Map (lao 1914) of Kapa'a Section Showing Roads, Railroads and Camps

Previous Archaeological and Cultural Studies of Kapa'a

During their expeditions around Hawai'i in the 1880s collecting stories from ka $p\bar{o}'e$ kahiko, Lahainaluna students stopped in Kapa'a and Kealia and gathered information regarding *heiau* of the region (Bishop Musuem Archives (HEN I:214). Fourteen *heiau* were named, suggesting that these two *ahupua'a* were probably more socially/politically/religiously significant in ancient times and a testament to the substantial population of these *ahupua'a*.

Unfortunately, the locations for most *heiau* were given as Kapa'a/Kealia, indicating that the exact location of the *heiau* was not identified. Of the fourteen *heiau*, five are definitely located in Kapa'a. These include the locations of *wahi pana* or sacred places, Mailehuna (in the area of the present day Kapa'a School), Pueo, Kuahiahi ((also spelled Kaahiahi and Keahiahi) the site of the first Government School in Kapa'a—adjacent to the Kuhiö Highway near the northern boundary of Kapa'a Ahupua'a), Makanalimu (in upland of Kawaihau) and Kaluluomoikeha. Kaluluomolkeha is thought to be the general area near the Mo`ikeha Canal and the present day Coral Reef Hotel.

There are no known remains of these *heiau* today. The exact locations of these *heiau* are unknown.

Table 3. Heiau of Kapa'a

Name	Location	Туре	Associated
Mailehuna	Kapa'a (Mailehuna is the	unknown	Kiha, Kaumuali'i/
	area of the present day		Lukahakona
	Kapa'a School)		
Pueo	Kapa'a	unknown	Kiha, Kaumuali'i/
			Lukahakona
Pahua	Kapa'a/Kealia	unknown	Kiha/ Lukahakona
Kumalae	Kapa'a/Kealia	unknown	Kiha/ Lukahakona
Waiehumalama	Kapa'a/Keilia	unknown	Kiha/ Lukahakona
Napu'upa'akai	Kapa'a/Kealia	unknown	Kiha/ Lukahakona
Noeamakalî i	Kapa'a/Kedlia	"heiau for birth of Kaua'i	Unknown
		Chiefs, like Holoholoku"	
Pu'ukoa	Kapa'a/Kealia	"unu type heiau"	Unknown
Piouka	Kapa'a/Kealia	"unu type heiau"	Unknown
Una	Kapa'a/Kealia	Unknown	Kiha/ Lukahakona
Mano	Kapa'a/Kealia	Unknown	Kiha/ Lukahakona

CIA KAPAA HIGHLANDS

Exploration Associates Ltd.

Name	Location	Туре	Associated
Kuahiahi	Kapa'a (govn't school stands on site now)	Unknown	Kaumuali'i/ Lukahakona
Makanalimu	Upland of Kawaihau	Unknown	Kaumuali'i
Kaluluomoikeha	Kapa'a	Unknown	Moʻikeha

4. Historic Properties in Kapa'a Ahupua'a (see Figure 6)

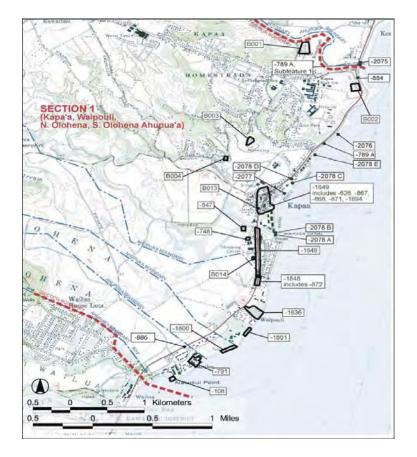
Site # 50-30-08-	Ahupua'a	Site Type/ Name (if any)	Location	Site Constraints	Reference
B001	Kapa'a	Historic Cemetery	South of bend of	Appears to be a	Kikuchi and
			Kapa'a Stream, a	discrete historic	Remoaldo 1992
			kilometer mauka	cemetery	
			from Kuhiö Hwy		
B002	Kapa'a	Historic Cemetery	Just mauka from	Appears to be a	Kikuchi and
			Kuhiö Highway,	discrete historic	Remoaldo 1992
			south of Kapa'a	cemetery	
			Stream		
B003	Kapa'a	Kapa'a Public	South of Kanaele	Appears to be a	Kikuchi and
		Cemetery	Road, one	discrete historic	Remoaldo 1992
			kilometer inland of	cemetery	
			Kuhiö Highway		
B004	Kapa'a	Historic Cemetery	North of Apopo	Appears to be a	Kikuchi and
			Road, one	discrete historic	Remoaldo 1992
			kilometer inland of	cemetery	
			Kuhiö Highway		
B013	Kapa'a	Historic Cemetery	Just mauka from	Appears to be a	Kikuchi and
			Kuhiö Highway,	discrete historic	Remoaldo 1992
			north of the	cemetery	
			Waikaea Canal		
B014	Kapa'a	All Saints	Just mauka from	Appears to be a	Kikuchi and
		Episcopal Church	Kuhiö Highway,	discrete historic	Remoaldo
		Cemetery	south of the	cemetery	1992:62-65
			Waikaea Canal		
547	Kapa'a	sub-surface	South of bend of	Archaeological	Spear 1992:3
		features including	Waikaea Canal,	monitoring in the	
		a firepit and a	mauka of Kuhiö	vicinity is	
		possible house	Highway	recommended	
		foundation			

Site # 50-30-08-	Ahupua'a	Site Type/ Name (if any)	Location	Site Constraints	Reference
626	Kapa'a	Burial	'Inia Street, makai of Kuhiö Highway, central Kapa'a	Consultation and monitoring in vicinity indicated	Jourdane 1995
748	Kapa'a	Minimal findings, a weak cultural layer (buried A-horizon)	South of the bend of the Waikaea Canal, mauka of Kuhiö Highway	Considered no longer significant within project area	Hammatt et al. 1994
789	Kapa'a/ Kealia	Historic Road	Coastal Cane Haul Road near Kawaihau Road turn off		Perzinski et al. 2000
867	Kapa'a	1 set of human remains	Kukui Street, just mauka of Kuhiö Highway, Kapa'a Town	Consultation and monitoring in vicinity indicated	Creed et al. 1995:50
868	Kapa'a	1 set of human remains	Lehua Street mauka of Kuhiö Highway, Kapa'a Town	Consultation and monitoring in vicinity indicated	Creed et al. 1995:50
871	Kapa'a	13 sets of human remains (Creed et al. 1995:50)	Inia Street, makai of Kuhiö Highway	Consultation and monitoring in vicinity indicated	Kawachi 1994; Creed et al. 1995:50
1848	Kapa'a	Cultural layer and sub-surface features	Along Kuhiö Highway between Wana Road and the Waikaea Drainage Canal	Archaeological monitoring in the vicinity is recommended	Hammatt 1991; Creed et al. 1995
1849	Kapa'a	Cultural layer and sub-surface features; Creed et al. 1995:53 expands boundaries to incl. burial sites, - 626, -867, -868 -871, and -1894	Along Kuhiö Highway between Inia Street and Kauwila Street extending to the coast	Consultation and monitoring in vicinity indicated	Hammatt 1991; Creed et al. 1995
1894	Kapa'a	11 sets of human remains	Ulu Street, just north of Kuhiö Highway, Kapa'a Town	Consultation and monitoring in vicinity indicated	Creed et al. 1995:50

Exploration Associates Ltd.

Site # 50-30-08-	Ahupua'a	Site Type/ Name (if any)	Location	Site Constraints	Reference
2075	Kapa'a/Ke ãlia	Highway Bridge Foundation (old Kaua'i Belt Road)	Kuhiö Highway at Kapa'a/ Keãlia River		Bushnell et al. 2002:55
2076	Kapa'a	Petroglyph	Rocky coast below former cane haul road (Site -789)	Preservation	Bushnell et al. 2002:55
2077	Kapa'a	Concrete steps (related to historic beach pavilion)	Near present Kapa'a Beach Park Pavilion		Bushnell et al. 2002:55
2078	Kapa'a	Historic Railway Alignment (2 Railroad Bridges, & RR Culvert Foundation)	Both railroad bridges span the Moikeha Canal; the RR culvert foundation is located north of the Kapa'a Swimming Pool.		Bushnell et al. 2002:55

CIA KAPAA HIGHLANDS



Exploration Associates Ltd.

In summary, the archaeological research of the Kapa'a, area has been somewhat skewed to development which has mostly occurred along the coast. Early 20th century archaeological studies attested to the existence of upland terraces, however subsequent studies in the 1980s found no record of upland sites. Although there is little in the way of surface archaeology of Kapa'a that has been able to withstand the test of time (with the exception of Kukui Heiau), archaeological studies have illustrated the vast potential for intact subsurface cultural layers. These cultural deposits extend throughout modern day Kapa'a Town, on the shorelines between the Waipouli Town Center and the Coconut Plantation Resort and along the coast in Olohena *makai* of the old Coconut Plantation Cinema. These cultural deposits suggest a long occupation of the area over many centuries beginning by the late 15th or early 16th centuries.

Figure 6. Historic Properties in Kapa'a, Waipouli and Olohena Ahupua'a.

RESULTS OF COMMUNITY CONSULTATION

As partial fulfillment of the Scope of Work, consultation with organizations and the community was conducted to identify knowledgeable *kūpuna* and participants to be interviewed, as well as others who could inform on the history of the subject area and previous land use. The organizations consulted were the State Historic Preservation Division, the Department of Land and Natural Resources (DLNR), the Office of Hawaiian Affairs, the Kaua'i/Ni'ihau Islands Burial Council, the Kaua'i Historical Society, and the Kaua'i Historic Preservation Review Committee (KHPRC).

A substantial effort was made to locate knowledgeable informants for the area of Kapa'a. An attempt was made to contact as many individuals as possible. These led us to the 5 knowledgeable parties that were interviewed for this project. A cultural impact assessment conducted for the Kapa'a-Kealia Bike and Pedestrian Path included a narrow corridor from the Waikaea Drainage Canal to Hömaikawa'a, a small inlet beyond Kealia (Bushnell et al. 2002). In addition cultural impact assessment was also conducted for the Kapa'a Relief Route (Bushnell et. al. 2004). Only one cultural impact assessment has been conducted for the uplands of Kapa'a for the proposed Water Reservoir *Mauka* Locale in Kapa'a, Kaua'i Island (Mitchell et. al. 2004). These CIA and historic research of the project area, community consultation and informant interviews were combined to provide an assessment of cultural traditions, both past and present.

Traditions were also collected in connection to the streams, canals and marsh areas where ' $\bar{o}pae$ and 'o'opu were once found in abundance. Fishing for 'oama in Kapa'a's canals continues to be a lively family tradition during the summers.

Consultation Process

Through the consultation process, five individuals were identified as potential informants. Three had written letters of their knowledge of the area (Stanley Vasques,

Exploration Associates Ltd.

Willie Sanchez, and Albert Fukashima) [see Appendix]. Two others informants gave a verbal interviews. One of these the Martin family spoke about the use of the lands for pasture when the Plantation ceased using the land for cane. The other informant was from the East Kauai Soil and Water District (Les Milnes) and had no knowledge any plantation ditches that were still intact within the project area. The old maps he had, showed the ditch system around Twin Reservoir which is located directly across Olohena Road from this property but the maps stop before this project area. This indicates that there were no permanent plantation ditch lines on this parcel.

Mr. Fukashima drew a map of his recollection of the land uses of the project area, which matched some of the historic maps for Kapa'a.





Figure 7 and 8 Showing Cattle and Goats (in the Distance) Grazing.

No Native Hawaiian informants came forward to discuss any traditional gather associated with this project area. The Office of Hawaiian Affairs gave a list of possible indiviuals with extensive knowledge of traditional cultural practices and resources but none knew of any for this project area.



Figure 9. KIUC's Solar Farm and Equipment Buildings.

Exploration Associates Ltd

TRADITIONAL CULTURAL PRACTICES OF KAPA' A

Burials

The coastline in Kapa'a once contained extensive sand dunes that were documented in travels throughout the nineteenth century (Knudsen 1991; Alexander 1991). Most of the sand dunes were modified or destroyed at the onset of the twentieth century. This was due to the extensive use of the coastal areas for ranching, settlement, and new transportation routes like trains and roads. Archaeological studies in the Kapa'a area demonstrate the widespread prehistoric use of sand as a medium for burials. Burials have been idenfied along the coast and extending well *mauka* of the coastline into present day Kapa'a Town. Cultural deposits found associated with burials in the Kapa'a area shed light on the Hawaiian tradition of burying members of the *'ohana* in the *kulaiwi*, or birth land.

For Hawaiians, "man's immortality was manifest in his bones...Even the bones of the living became symbols of the link between man's progenitors and his own eventual immortality" (Pukui et al. 1972:106). Thus, the discovery of *iwi* (bones) is a very sensitive issue for the Hawaiian community requiring much mediation and protocol.

No burials are believed to be present within the project area and none are known in the vicinity.

Marshlands of Kapa'a

The areas inland of Kapa'a and Waipouli Towns were formerly the marshlands of Kapa'a. During the 20th century, portions of the marshlands of Kapa'a and Waipouli were filled, drained and designated as marginal agricultural lands. Traditionally, however, these marshlands were once much more significant. Westerners may call them "swamps," but Hawaiians who grew up in the Kapa'a and Waipouli area knew they were fishponds (Bushnell et. al. 2004). Many *kama'aina* recall fishing for freshwater shrimp and

gobies, the 'opae and 'o'opu. For the Kaneakua brothers, their childhood memories of 'opae are tied to the old Chinese vendors who once traversed the neighborhood selling the shrimps.

I can remember Chinese, they used to catch shrimp, fresh water shrimp in big five gallon can. They put it in there, both side and they have their stick across, walking through the little village that we were over there and used to come out and say, "'Opae, 'Opae" and families who want buy the 'Opae and they used to dig it out in a big a scoop, bowl, and was so much you know. Yeah, those were the days. Our streams used to be loaded with shrimp (Interview with J. & W. Kaneakua 8/1/02 in Bushnell et al. 2002).

One informant said that his experience catching 'opae centered on the irrigation ditches that drained the marshlands behind Kapa'a. "My first lessons in swimming were in the drain ditches the sugar people created to dry out their cane lands. Also in the ditches were the 'opae or river shrimp. I caught 'opae and cooked them with soy sauce in recycled oil sardine cans." (Interview with G. Hiyane, 5/14/03 in Bushnell et. al. 2004). One individual who grew up in Pueo Camp adjacent to the marsh recalls frequenting the irrigation ditches in Waipouli for 'opae, 'o'opu, and pantat (catfish) that were then sold to the old Chinese men in the camp for 10¢ (Personal communication with G. Mukai, 8/5/03 in Bushnell et. al. 2004).

Mr. Sokei who grew up in a rice growing family in the back of what is known as All Saints Church in Kapa'a shared some memories of his home in the 1930s that may reflect the landscape a hundred years prior. Mr. Sokei remembers the family home located on high ground above the marsh. "Back then, the land was natural, full of mounds. Rice was cultivated in fields all the way to the hills. The water level in the marsh would go up and down with the tide and when there was lots of water, one could find 'o'opu, 'opae, catfish, frogs and mud turtles for eating" (Personal communication with T. Sokei, 7/28/03 in Bushnell et. al. 2004). Likewise, the kuleana awards of the 1840s and 1850s present a picture of homes scattered on the edges of the marsh and on islands of high ground within the marsh. Numerous 'auwai were constructed to irrigate lo'i kalo. Hau bush was shaped into fences to separate kuleana or physical features and fishponds were built to stock fish. For Hawaiians living the marsh was an extremely productive area constituting the basis of their existence.

The notion that the marshlands were quite significant traditionally is also evident in the Hawaiian place names, particularly the wahi pana (storied places) associated with the Kapa'a/Waipouli marsh. Mãkaha-o-Kupãnihi was a pond, a "deep pool set aside for ali'i to bathe in" located at the border of Kapa'a and Waipouli Ahupua'a presumably within the marsh (Lahainaluna Students Compositions, No. 15). It was here that Kaumuali'i's half-brother Keawe was shot to death forever defiling the waters of Kupãnihi. Another wahi pana in this district was Këwã. The proverb 'ke kalukalu o Kēwā' refers to a certain type

Exploration Associates Ltd

of grass, kalukalu (used in making a very soft gauze or kapa) found growing in the marshlands of Kapa'a and Waipouli (Fornander 1916:IV:162).

Gathering for Plant Resources

Hawaiians utilized upland resources for a multitude of purposes. Forest resources were gathered, for not only the basic needs of food and clothing, but for tools, weapons, canoe building, house construction, dyes, adornments, hula, medicinal and religious purposes. The present project area is dominated by alien vegetation (albezia, ginger, California grass) although some traditional cultigens (banana, bamboo, kid and historically introduced food plants (papaya) are present as well. Within the project area itself no specific documentation was found regarding gathering of plants during traditional Hawaiian times. During this assessment there were no ongoing practices related to traditional gathering of plant resources identified in the present project area. None of the individuals contacted for this assessment identified any native plant gathering practices within the project area.

Historic Properties

No historic properties were identified within the project area or in the vicinity. The density of identified historic properties is far greater near the coast of Kapa'a Ahupua'a. For a listing of the historic properties of Kapa'a, Kaua'i, see Table 4.

Trails

Based on nineteenth and twentieth century maps the primary transportation routes mauka/makai correlated closely to the existing major roadways. During this assessment there were no trail systems identified in the proposed project area.

Planation Ditch System or 'Auwai

Based on the archaeological assessment (McMahon, 2012), field checks, documentation from land records, plantations records and maps, and informants information, no remnants of these historic properties exist. Several pieces presumed to be rem-

nant of the metal flumes (transportable irrigation) were found. It is also thought that the existing roads on the property might be filled.



Figure 10. Remnant Road and Cattle Grazing in the Project Area.

Exploration Associates Ltd.

SUMMARY AND CONCLUSIONS

A cultural impact assessment was conducted for the proposed Kapa'a Highlands Phase II. Historic research of the project area was carried out to identify any cultural resources or traditional cultural practices associated with the area encompassing the proposed Kapa'a Highlands Phase II. In addition, community consultation was conducted. An attempt was made to contact parties regarding cultural knowledge, land use history, cultural sites and traditional Hawaiian or other cultural practices in the vicinity of the project area. Five individuals came forward as knowledgeable informants. In addition to the informants, other community members shared valuable information regarding traditional land use, attitudes and practices associated with the project area.

The marshlands of Kapa'a were once a significant resource prior to Western contact. The fringes of the marsh were utilized for lo'i kalo, and other resources including the gathering of kalukalu, a type of grass utilized for kapa. Places in the marshes also served as fishponds. Vestiges of the cultural significance of the marshlands are retained in the *mo'olelo* and *'olelo no'eau* particular to this area. With the establishment of the sugar plantations in the late nineteenth century, the marshlands were significantly altered. Marsh areas were drained and filled to create more dryland for commercial agriculture and pasture land. Several individuals consulted and interviewed grew up fishing for *'opae* and *'o'opu* in the irrigation ditches which once drained the swamps. They expressed sadness at the changing of the landscape and the passing of their childhood traditions with the final draining and filling of the swamps. No further concerns regarding the marshlands were expressed other than the presumed low potential of possibly encountering habitation deposits and burials related to former LCA parcels.

This report documents the use of the '*auwai* or plantation ditches for irrigation and water use by the residents up until the 1960s. The '*auwai* were also utilized for a variety of activities beyond their primary irrigation purpose. The bulk of the '*auwai* have been lost through modern pasturage, disuse and adjacent road improvements.

In general the community emphasized the importance of communicating with the 'ohana of Kapa'a regarding changes to the land. This includes asking permission of the 'ohana, including 'uhane (immortal spirits) for opening up the land to proposed new

uses. It was stressed that this and other protocols are necessary to "open the path" for change, thus avoiding accidents and potential obstacles of a cultural nature.

In summary, there are no known traditional resources or cultural practices associated with the Kapaa Highlands Project Area.

Exploration Associates Ltd.

BIBLIOGRAPHY

Akina, Joseph 1913 "I Ke hou I Ka Lulu-o-Moikeha I ka laula o kapaa", Ku'oko'a. May 2-9, 1913. Bishop Museum Archives HEN Place Names, Kauai. Alexander, William Patterson 1991 "A Tour of Kauai in 1849: Private Journal of William DeWitt Alexander," The Kauai Papers, Kauai Historical Society, A Kauai Historical Society Publication, Lihue, Kauai, HI. Armitage, George T.and H.P. Judd 1944 Ghost Dog and Other Hawaiian Legends; Advertiser Publishing Co., Ltd., Honolulu. Armstrong, Warwick, Ed. 1973 Atlas of Hawai'i, University of Hawaii Press, Honolulu. Barrère, Dorothy, compiler 1994 The King's Māhele: The Awardees and Their Lands, Honolulu, HI. Beckwith, Martha W. 1970 Hawaiian Mythology, University of Hawaii Press, Honolulu, HI. Bennett, Wendell C. 1931 The Archaeology of Kaua`i, Bishop Museum Bulletin 80, Honolulu. Bingham, Hiram 1847 A Residence of Twenty-One Years in the Sandwich Islands, Huntington, Hartford.Conn., Convers, New York **Bishop Museum Archives** HEN I: 214 "Heiaus of Kealia and Kapa`a" and "Well Known Things [or Places]". HEN I: 215 "Famous Things mentioned by Two Men". HEN I: 216 "Heiaus from Kapa'a to Kealia" and "Things for which Kapa'a was Known". Borthwick, Douglas F. and Hallett H. Hammatt CIA KAPAA HIGHLANDS 48

1999 Archaeological Monitoring and Burial Treatment Plans for the Proposed Improvements to the Kapa'a Seventh-day Adventist Church, Kapa`a Ahupua`a, Puna District, Kaua`i Island (TMK 4-5-03: 19), Cultural Surveys Hawai'i, Kailua, HI.

Boundary Commission see Commission of Boundaries

Buck, Peter H. (see also Te Rangi Hiroa)

- 1964 Arts and Crafts of Hawaii, Bishop Museum Special Publication 45, Vol. I, Honolulu.
- Bureau of Land Conveyances

Grant 8248

Bushnell, K.W., D.W. Shideler, and H. H. Hammatt

- 2002 Cultural Impact Assessment for the Proposed Kapa'a -Kealia Bike and Pedestrian Path, Kapa'a and Kealia, Kawaihau District, Kaua'i Island, Hawai'i (TMK: 4-5, 4-6-14, 4-7-03 & 04), Vols. I & II; Cultural Surveys Hawai'i, Inc., Kailua, HI
- 2004 Cultural Impact Assessment for Kapa'aRelief Route: Kapa'a Waipouli, Olena and Hanamaulu, Kaua'i Island, Hawai'i Cultural Surveys Hawai'i, Kailua, HI

Bushnell, Kristina and Hallett H. Hammatt

2000 An Archaeological Monitoring Report for Improvements to the Kapa'a Seventh-Day Adventist Church, 1132 Kuhio Highway, Kapa'a Ahupua'a, District of Puna, Island of Kauai (TMK 4-5-03:19), Cultural Surveys Hawaii, Kailua, HI.

Bushnell, K.W., Melanie Mann, Douglas Borthwick, Tony Bush, Todd Tulchin, David Shideler and Hallett H. Hammatt

2003 Archaeological Inventory Survey for the Proposed Kapa'a/Kealia Bike and Pedestrian Path, Kapa'a and Kealia, Kawaihau District, Kaua`i Island, Hawai (TMK 4-5, 4-6-14, 4-7-03 & 04). Cultural Surveys Hawaii, Inc. Kailua, HI.

Calis, Irene

2000 End of Field Work Report: Human Burial Removal and Archaeological Monitoring, Kapa'a Beach Park Public Bathroom Installation, Kapa'a, Kaua'i Scientific Consultant Services.

Chafee, David B., Berdena Burgett and Robert L. Spear

1994a An Inventory Survey of a Mamane Street Houselot, Kapa'a Ahupua'a, Kawaihau District, Puna, Island of Kaua'i (TMK: 4-5-09:51), SCS Inc., Kane'ohe, HI.

Exploration Associates Ltd.

1994b An Inventory Survey of a Kukui Street Houselot, Kapa'a Ahupua'a, Kawaihau District, Puna, Island of Kaua'i (TMK: 4-5-09:10), SCS Inc., Kane'ohe, HI.

Chaffee, David B. and Robert L. Spear

1995 A Reconnaissance Survey Letter Report, Earl & Maggie Arruda Property, Kapa'a, Kaua'i, Hawai'i, TMK 4-4-02:100 Scientific Consultant Services, Inc. Kane'ohe, HI.

Ching, Francis K. W.

1976 Letter Report: Archaeological Reconnaissance - Report, Kapa 'a "Wastewater Treatment and Disposal System, ARCH 14-96, Letter to R. M Towill Corporation, ARCH, Lawa'i, Kaua'i, HI.

Clark, John R.K.

2002 Hawai'i Place Names, Shores, Beaches and Surf Sites, University of Hawaii Press, Honolulu, HI.

Commission of Boundaries

1864-1905 Record of Commission of Boundaries for the Island of Kaua'i, vol. 1, Honolulu, HI.

Condé, Jesse C. and Gerald M. Best

1973 Sugar Trains, Narrow Gauge Rails of Hawaii, Glenwood Publishers, Felton, CA.

Cook, Chris

1999 "Kaua'i, the Garden Island: A Pictorial History of the Commerce and Work of the People", Donning Co., Virginia Beach, VA.

Cooper, George and Gavan Daws

1990 Land and Power in Hawaii, The Democratic Years; University of Hawaii Press, Honolulu.

Coulter, John Wesley

1931 Population and Utilization of Land and Sea in Hawaii, 1853 Bernice P. Bishop Museum Bulletin 88, Honolulu, Hawaii.

Coulter, John Wesley and Chee Kwon Chun

1937 Chinese Rice Farmers in Hawaii, University of Hawai'i, Honolulu.

Creed, Victoria, Hallett H. Hammatt, Gerald K. Ida, Ian Masterson and John Winieski

- A Summary of the Archaeological Monitoring for the Kapa'a SewerlineProject Waipouli and Kapa'a Ahupua'a, Puna District, Kaua'i (TMK: 4-3-09 and 4-5-03
- to 11), Cultural Surveys Hawaii, Kailua, HI.

Damon, Ethel M.

- 1931 Koamalu, Privately printed at the Honolulu Star-Bulletin Press, Honolulu, (2 Volumes).
- Dega, Michael F. and James Powell
 - 2003 Archaeological Monitoring During Phase I of the Kaua'i Rural Fiber Optic Duct Lines Project, Kaua'i Island, Hawai'i. Scientific Consultant Services

Dole, Charles S.

1929 The Hui Kawaihau" in Papers of the Hawaiian Historical Society, Number 16, Honolulu.

Donohugh, Donald

2001 The Story of Koloa, A Kaua `i Plantation Town, Mutual Publishing, Honolulu, HI.

Elmore, Michelle and Joseph Kennedy

2003 An Archaeological Monitoring Report for the Proposed Kiihio Drainage Improvements Kapa'a and Anahola (Project # 56AC-01-01) Located in Kawaihau District, Island of Kaua ACPI.

Foote, Donald E., Elmer L. Hill, Sakuichi Nakamura, and Floyd Stephens

1972 Soil Survey of the Islands of Kauai, Oahu, Maui, Molokai, and Lanai, State of Hawaii. Soil Conservation Service, U.S. Department of Agriculture.

Fornander, Abraham

1878-85 An Account of the Polynesian Race, Its Origin and Migrations and the Ancient History of the Hawaiian People to the Time of Kamehameha I, 3 vols., Trubner & Co., London.

Fornander, Abraham

1917-1918 Collection of Hawaiian Antiquities and Folklore, T.G. Thrum edit., Memoirs of the Bernice Pauahi Bishop Museum (Vol. IV & V), Bishop Museum Press, Honolulu.

Fornander, Abraham

1996 Ancient History of the Hawaiian People to the Times of Kamehameha I, with an Introduction by Clen Grant, Mutual Publishing, Honolulu, HI.

Garden Island Newspaper

1955 "Geologists Says Kapaa Coral Removal No Threat to Town". September 21, 1955.

Exploration Associates Ltd.

- 1963 "Kapaa Blames Feceral Role As Erosion Continues. Says Barrier on Reef is Required". October 30, 1963.
- 1983 "Centennial Year, Kapa'a School Wants Pix of its 100 Years". April 1, 1983.

Giambelluca, Thomas W., Michael A. Nullet and Thomas A. Schroeder

1986 *Rainfall Atlas of Hawaii,* Department of Land and Natural Resources, Honolulu, HI.

Glick, Clarence E.

1980 Sojourners and Settlers: Chinese Migrants in Hawaii. Hawaii Chinese History Center and The University Press of Hawaii, Honolulu.

Hammatt, Hallett H.

- 1981 Archaeological Reconnaissance of 52.56 Acres for a Proposed Subdivision, TMK:4-8(?)-13-1, Kapa'a, Puna, Kaua'i Island, ARCH Report 140298, Prepared for Waialeale Partners.
- 1986 Archaeological Reconnaissance of the Makaleha Springs Water Source Development, Kapa'a, Kaua'i TMK: 4-6-01:1, Cultural Surveys Hawaii, Kailua, HI.
- 1987 Letter Reports on Kapa'a Sewerline Project
- 1991a Archaeological Subsurface Testing for the Proposed Kapa 'a Sewer line, Wailua, Olohena, Waipouli and Kapa 'a, Kaua `i, Cultural Surveys Hawai`i, Kailua, HI.
- 1991b Archaeological Subsurface Testing for the Proposed Kapa'a Sewerline, Wailua, Olohena, Waipouli and Kapa'a, Kaua'i, Cultural Surveys Hawai'i, Kailua, O'ahu.

Hammatt, Hallett H., Rodney Chiogioji, Gerald K. Ida, and Victoria S. Creed

1997 An Archaeological Inventory Survey for the Kuhio Highway Widening and Bypass Options within the Ahupua'a of Wailua, South Olohena, North Olohena, Waipouli & Kapa'a, Island of Kaua'i , with Appendix on Palynology by Jerome Ward, Ph.D., Cultural Surveys Hawaii, Kailua, HI.

Hammatt, Hallett H., Gerald K. Ida, and Rodney Chiogioji

1994 Archaeological Document Review and Assessment of Three Alternative Widening and Bypass Options for the Kuhio Highway Within the Ahupua'a of Hanamaulu, Wailua, South Olohena, North Olohena, Waipouli & Kapa'a, Lihu'e and Kawaihau Districts, Island of Kaua'i, Revised 1994, Cultural Surveys Hawaii, Kailua, HI.

Hammatt, Hallett H., Gerald K. Ida and William H. Folk

1994 Archaeological Inventory of a 1.87-Acre Parcel, Kapa'a, Kaua'i (TMK 4-5-05:6), Rev. August 1994, Cultural Surveys Hawaii, Kailua, HI.

Hammatt, Hallett H. and David W. Shideler

2004 Archaeological Assessment of Alternative Routes Proposed for the Lydgate to Kapa'a Bike and Pedestrian Pathway Project Within the Ahupua'a of Wailua, South Olohena, North Olohena, Waipouli and Kapa'a, Cultural Surveys Hawai'i, Kailua, HI.

Hammatt, Hallett H., David W. Shideler and William H. Folk

2002 Archaeological Study in Support of Proposed Kuhio Highway Improvements (Kapa'a By-Pass) Hanama'ulu to Kapa'a Ahupua'a, Kaua'i, Cultural Surveys Hawai'i, Kailua, HI.

Handy, E.S. Craighill

1940 The Hawaiian Planter, Volume 1, Bishop Museum, Bulletin No. 161., Honolulu, HI.

Handy, E.S. Craighill, and Elizabeth G. Handy

1972 Native Planters in Old Hawaii, Bishop Museum Press, Honolulu, HI.

Hawaii State Archives

1837 Interior Department, Land, Incoming Letter. August 1837.

1882 Interior Department, Letter book, Vol. 20, p. 426, Letter from Spalding to the Honorable Jacob Hardy, Circuit Judge—Fourth Circuit Kauai

Hawaii Territorial Planning Board

1940 Master Plan of the Town of Kapa'a, In collaboration with the Kaua'i County Board of Supervisors, Publication No. 8. Advertiser Publishing Co., Honolulu, HI.

Honolulu Advertiser

1997 "Amfac to put more land up for sale: Tracts on Kaua'i, Big Island" by Mike Gordon. July 7, 1997. Section Bl.

1960 "Kaua'i Tries to See into Future. March 20, 1960.

Jarves, James Jackson

1844 Scenes and Scenery in the Sandwich Islands and a Trip through Central America 1837-42, J. Munroe and Co., Boston.

Exploration Associates Ltd.

Joesting, Edward

1984 Kaua'i, The Separate Kingdom, University of Hawaii Press and Kaua'i Museum Association, Ltd., Honolulu

Jourdane, Elaine

1995 Inadvertent Discovery of Human Remains at 1382-A Inia Street, Kapa'a , Kaua'i (Kapa'a Sewerline Project Laterals) Site 626, SHPD, Honolulu, HI..

Kalākaua, David

1888 The Legends and Myths of Hawaii, Charles L. Webster, (Reprint of three volumes published in 1877-85), New York.

Kamakau, Samuel Manaiakalani

1961 Ruling Chiefs of Hawaii, The Kamehameha Schools Press, Honolulu, HI.

Kamakau, Samuel Manaiakalani

1976 The Works of the People of Old, Bishop Museum Special Publication, No. 61, Honolulu.

Kapa`a Elementary School

- 1933 Kapaa Elementary School, Kula O Kapa'a, 1883-1933, Published by the school on its fiftieth anniversary, Kapa'a , Kaua'i .
- 1983 Kapa 'a School 1883 1983: A "Century of Knowledge". Kapa 'a Elementary, Kapa `a, Kaua `i.

Kawachi, Carol T.

1994 Inadvertent Burial at 1316 Inia Street (Jasper) TMK 4-5-08:33, Kapa 'a, Kawaihau, Kauai 50-30-08-871, State Historic Preservation Division, Honolulu, HI.

Keaweamahi, D.

1876 "Huakai makaikai ia Kauai." Ka Lahui Hawai'i, 10 & 17 August 1876."Tour of Kauai." English Translation by M.K. Pukui. BMA: HEN Thrum #227.

Kikuchi, William K. and Susan Remoaldo

1992 Cemeteries of Kaua'i, Vol. 1, Kaua'i Community College and University of Hawai'i, Puhi, Kaua'i.

King, Robert D.

1935 "Districts in the Hawaiian Islands" In Coulter, John Wesley (compiler) A Gazetteer of the Territory of Hawaii, University of Hawaii Research Publications, No. 11, University of Hawaii, Honolulu, Hi.

King, Robert D., compiler

1942 Real Property, Appraisers Manual, Honolulu, HI.

Klass, Tim

1970 World War II on Kauai: Historical Research, Prepared for the Kauai Historical Society by The Westland Foundation, Portland, Oregon.

KRD (Kaua'i Renovation and Development - Kaipo Akana)

1994 Archaeological Monitoring of the Rock Wall Revetment for Burial Site -746

Lai, Violet L. assisted by Kum Pui Lai

1985 He Was a Ram, Wong Aloiau of Hawaii, Published for the Hawaii Chinese History Center and the Wong Aloiau Association by University Press of Hawai'i, Honolulu.

Lydgate, J.M.

1917 Kaumuali'i, The Last King of Kaua'i, Hawaiian Historical Society, Annual Report No. 24, Honolulu.

Lydgate, John M.

1916 "The Pictured Rocks", The Garden Island, 22 February: 5.

MacDonald, G.A. and Abbott, A.T.

1970 Volcanoes in the Sea. University of Hawaii Press, Honolulu.

McMahon, Nancy A.

1996 Archaeological Inventory Survey for 5 Unit Apartment, TMK: 4-5-05:8, Kapa'a, Kawaihau, Kaua'i, Exploration Associates, Ltd., Koloa, Kauai, HI.

1994 Inadvertent Burial Find, Kapa 'a, Kawaihau, Kaua `i, SHPD, Honolulu, HI

- 1993a Inadvertent Burial Discovery and Disinterment, Site 50-30-09-6011, State Preservation Division, DLNR, Honolulu, HI.
- 1992a Field Inspection Report for Site 50-30-04-1880, on file at State Historic Preservation Division.
- 1992b Field Inspection Report for Site 50-30-04-1881, on file at State Historic Preservation Division.
- 2012 An Archaeological Assessment for the Kapaa Highlands Phase II, TMK: (4) 4-3-03:01, Exploration Associates Ltd, Lihue, Kauai

Mitchell, Auli'i and Hallett Hammatt

2004 A Cultural Impact Assessment For A Proposed Water Reservoir, Kapa'a Ahupua'a, Kawaihau District, Kaua'i, TMKS 4-6-11:, 4-6-8:24, 4-6-03: 30, Cultural Surveys Hawaii, Kailua HI

Malo, David

1951 Hawaiian Antiquities, Bishop Museum Press: Honolulu.

CIA KAPAA HIGHLANDS

Exploration Associates Ltd.

Nakuina, Moses K.

1990 The Wind Gourd of La'amaomao, Translated by Esther T. Mookini and Sarah Nakoa, Kalamaku Press, Honolulu.

Office of the Commissioner of Public Lands

1929 Indices of Awards, Made by the Board of Commissioners to Quiet Land Title in the Hawaiian Islands.

Pacific Planning & Engineering, Inc.

1992 Environmental Assessment and Environmental Impact Statement Preparation Notice Kuhio Highway, Hanamaulu to Kapaa Project Number 56A-07-90, Kapa'a, Kaua'i, Hawai'i, For U.S. Department of Transportation Federal Highways Administration and State of Hawai'i, Department of Transportation Highways Division.

Perzinski, Mary and Hallett H. Hammatt

2001 A Summary of Archaeological Monitoring for the Kuhio Highway, Waikaea Bridge Widening Project Kapa'a Ahupua'a, Kawaihau District,

Kaua'i Island (TMK: 4-3-06 to 4-3-08), Cultural Surveys Hawaii, Kailua, HI.

Porteus, Stanley B.

1962 A Century of Social Thinking in Hawaii, Pacific Books Publication, Palo Alto, CA.

Pukui, Mary Kawena

- 1983 Olelo No'eau: Hawaiian Proverbs and Poetical Sayings, Bishop Museum Special Publication No.71, Bishop Museum Press, Honolulu.
- 1986 Hawaiian Dictionary, 2nd Edition, University of Hawaii Press, Honolulu, HI.

Pukui, Mary K., Samuel H. Elbert and Esther Mookini

1974 Place Names of Hawai'i, University of Hawai'i Press, Honolulu.

Rice, William Hyde

1923 Hawaiian Legends, Bernice P. Bishop Museum Bulletin 3, Honolulu..

Spear, Robert L.

1992c Letter Report Concerning Monitoring for the Cost-U-Less Project Kapa'a, Kaua'i, Hawai'i (TMK: 4-5-5:4&9), Scientific Consultant Services Inc.

Territorial Planning Board, Territory of Hawaii in collaboration with the County Board of Supervisors, County of Kaua'i

1940 Master Plan of the Town of Kapaa, County of Kauai, Hawaii, Publication No. 8, Advertiser Publishing Co., Ltd., Honolulu.

Thrum, Thomas G.

- 1906 "Heiaus and Heiau Sites Throughout the Hawaiian Islands, Kauai, in: Hawaiian Almanac and Annual 1907, pp. 36-48, Honolulu, HI.
- 1923 More Hawaiian Folk Tales, A.C. McClurg & Co., Chicago.
- 1998 Hawaiian Folk Tales: A Collection of Native Legends, Mutual Publishing, Honolulu.

Vancouver, George

1798 A Voyage of Discovery to the North Pacific Ocean and Round the World Performed in the Years 1790-95, 6 vols., John Stockdale, London.

Van Ryzin, Karl and Hallett H. Hammatt

2004 An Archaeological Assessment For The Proposed Water Reservoir, Kapa 'aAhupua 'a, Kaua `i TMK 4-6-03:10 Cultural Surveys Hawai`i, Kailua, HI.

Wichman, Frederick B.

- 1998 Kaua'i Ancient Place Names and Their Stories. University of Hawaii Press: Honolulu.
- 1985 Kauai Tales, Bamboo Ridge Press, Honolulu, HI

Wilkes, Charles

1845? Narrative of the United States Exploring Expedition, During the Years 1838, 1839, 1840, 1841, 1842, 5 Vols. Lea and Blanchard, Philadelphia, Pa.

Exploration Associates Ltd.



Letters from Informants

VEN: 4. 9012 4:35PX

- No 4410 - 17 171

I worked for linge Plantation From 1963 - 1985 in UAULOUS Jobs I worked in FapRA 20, opproximately 80-100 acres, of which The Cap 4-3-03-1 is a position of This field my father and uncles, else, worked in Then freidy in The 1930's 1970's I Worked in Kapaa 20 any other year as a bulldozen briver pushing cane as a crane operator and with The Plans department Pluming This Pield AT no Time did we ever see of heard of anyone finding any human remains or gravesites in this Field If you have greations or require additional information, Please 62.11 Mr. at 651-8978

> Stanley Vaiguers 1737 4414 Ka Kaper H, 96746

Exploration Associates Ltd.

December 30, 2011

To Whom It May Concern.

1 Willie Sanchez was the first person to work in the area of TMK (4) 4-3-03-1 after Amlac Sugar sold the property, Istanted mowing the property in about 1999. The agricultural water system was abandoned and the interior ditches have become almost flat from non-use. I have never seen any historical or cultural items on this property. I mowed the property for about 5 years. The property is now overgrown with guinea grass and hale koa.

Willie Sanchez

GREG Allen

The sugar Cane Land that you asked me Chocit washest used by the Make - Sugar Company which washed in beahing. After it closed the Lince Plantation Comany Took over the Lands from Grabble to Lince

I Don't KNOW When these hand where is sed IN Sugar CONE, I belive it was in the early 1800' the agriculture practice changed over the years to have better yeilds to produce sugar.

For my Part the company that I worked for was called Hawaiian Sugar Planters 955x, which we did the propendation of New Variation over all the years that I worked and other types of Bajiniments.

Looking back For the 44 years that I worked. For our company there has been a number of years We worked # IN these Fields that covers the waipold We have greas where sugar corre was revised.

To my KNOWLORGE For the Number of years that We wanked in thisse Fields, we never Did come across any Helay or bander grounds in these greas that I know of . If it Did exist it most likely is Far beyond my time -

Sincerely albert Falershi AIBERT FUKASHIMA 5-9-10



