TESTIMONY OF NIGHT WALKERS

Aloha,

My name is Herman Kalani Naeole. I live at Kilauea Mauka right next to Kahoma Stream. I live up on the hillside, corner lot. We moved there in 1972, with my Dad and my Mom. My dad had a small farm next to the river, raising chickens, ducks, and guinea hens. At times we worked late down at the farm. One night we were working late and around midnight, it all happened.

All I heard was my Daddy telling me to turn off the 'Kukuihelepo' (the lantern) and which I did. And then my Daddy said 'Be quiet, don't say anything. After a while, he would say to me 'Do you hear anything?' and I say 'No. Then he said, 'Listen, listen good.' Seconds later, he said 'Do You hear it now?' And I would say 'Yes', sounds like water coming down the stream. Lots of water'. It sounds like boulders coming down the stream. Then my Dad said, 'No, that is not boulders. Those are footsteps.' And it got louder and louder as they got close, then real loud as they all started passing us. As the footsteps started fading, I looked up and saw silhouettes of people walking down the stream towards the ocean. And then I said to my Dad, 'Dad that is over a hundred people walking down', and my dad said in Hawaiian 'Kulikuli' which means to be quiet.

Latert as we were walking home, I asked him why did we turn off the lantern and why did they pass through here. And he said, 'These people are called night walkers They walk in the dark. That's why I told you to turn the lantern off. Then my Daddy said that there's got to be burial sights in this area and also there must have had a village here, so they come back to their village to come home to visit.

To the best of my knowledge, the night walkers do exist and I believe that this area should be left alone so they can come and go without any disturbance.

Mahalo Glerman Kalani Theole



My name is Victoria Cheromcka and I have lived on Maui for 25 years. I bought my first home in 2002, a 1939 plantation house in old Wailuku town. Becoming a homeowner was truly a life changing experience, one that inspired me to become a Realtor. I earned my real estate license a year later and have helped many renters become homeowners in the last 10 years. My primary goal as a Realtor is to enable others to realize this dream for themselves.

Real estate values are so high on Maui and the challenges for first time buyers are so huge that I have found myself volunteering in many arenas over the years to fight for the cause of affordable housing. It is not easy to help Maui's work force become home owners and I view this advocacy as part of my job.

I have served on the Affordable Housing Committee of the Realtors Assoc. of Maui since 2005, was named chair person in 2007 and continue in that capacity through today. I have volunteered extensively with Housing for the Local Person aka HELP, FACE, Na Hale O Maui and serve on the Family Selection Committee for Habitat for Humanity.

Currently I am leading a Task Force comprised of Realtors and lenders, which is supported by the Maui County Dept of Housing and Human Concerns. We have banded together to get Maui condos back on the HUD approved lending list. Recertifying these condos will once again allow for condo purchases using safe, low down payment FHA and USDA loans.

Buying one's first home on Maui is not easy. We need many tools in our affordable housing tool belt here where our basic dirt is so expensive. Even with current lower market values and historically low interest rates, prices still are higher than most of America.

This year I am lucky to get entry level buyers into condos for under \$200,000 and that will soon be impossible. Finding houses under \$500,000 that are in decent condition and will qualify for a loan is becoming harder every month.

Yesterday I pulled the active listings in Lahaina, Napili, Kahana and Honokawai priced under \$500,000. There are only four on the entire west side and they are not pretty. I have attached the MLS printouts for your review. One is bank owned, one is a short sale, one has extensive fire damage, and several if not all have illegal additions. And most important, several if not all four will have difficulty qualifying for a loan. These four properties are what an entry level buyer has to choose from if they want a single family home in West Maui.

It is very important to realize the distinction between affordable housing and low income housing. Many people don't understand the difference and this adds to their resistance and their "not in my back yard mentality". Our work force, Maui's nurses, business owners, hospitality workers, teachers, civil servants, our professional work force as a whole need to be able to buy homes that are safe, lendable and affordable. Otherwise they will always be renters. Or they will leave Maui. That is very sad.

Finally, I would like to comment on the planned deed restrictions proposed for these homes relating to continued affordability. The 25 and 30 year restrictions used by Habitat for Humanity with shared equity increasing each year results in beautifully effective, long term affordability. The 5, 3 and 1 year restrictions for the rest of the project are too short and will repeat the mistakes made in the past of subsidizing one and only one owner with these short term restrictions.

I remember when people waited in line overnight to get into Ohia in Kehalani, Wailuku. I was there with a client. Many of these same people also lined up to sell as soon as the affordability restriction was waived 3 years later and those owners pocketed \$100,000 or \$200,000 in equity. A portion of this equity should have been better used to underwrite the home for another family. Shared equity restrictions that diminish over time are fair and reasonable. Subsidizing the first owner **only** is not effective affordable housing.

I encourage your support for this project together with a review of, and increase in, the affordability related deed restrictions.

Kahoma Residential Project will provide good neighbors thrilled and excited to have a home of their own. Imagine your son or daughter trying to find a home on the west side in this market.

Look at those listings I have attached to my testimony.

Understand the need.

It is real and will only get worse.

Mahalo for your time and support.

Victoria Cheromcka Realtor Broker Island Sotheby's International Realty

808-276-7130

Residential - Realtors Association of Maui



Date: 03/06/2013

Customer Photo Gallery



MLS #:351713 ACTIVE

Address: 396 Paeohi St

Bedrooms/Baths: 3 / 1.00 **Unit: Living Area SqFt:** 1040 **Res Condo:** No

Lanai SqFt - Covered/Uncov:

Land SF/Acres: 5702 / 0.1309

Year Built/Remodeled: /

Garage/Carport: / Ohana Bedrooms/Baths: /

Ohana Living Area SqFt: View: Mountain Waterfront: None Type: Single Family

TMK: 2 - 4 - 5 - 023 - 041 - 0000

District: Lahaina **Subdivision:** Mill Camp **Neighborhood:**

Pool:

Central A/C House: No Tax Year Ending: Property Taxes \$/Mo: Tax Exemption: \$ Association Dues: Maintenance Fee \$/Mo: **List Price:** \$335,000 Fee Simple

Original Price: \$335,000


Potential Short Sale: No REO: No
Listing Date: 3/21/2012 DOM: 350
Listing: Exclusive Right to Sell
Sold Price: Short Sale:
Contract Date: Concessions:


Closing Date: Sold Terms:

Listed by: Shore To Shore Realty, Inc

Original structure built circa 1940. Remodeled over the years. Electrical and plumbing upgrades. Covered laundry area with extra workspace under cover. Covered carport. Outside shed and housing for solar heater. Master bathroom. Two additional showers/commodes located near laundry. Oldstyle "furo" no longer in use. Fruit trees include orange and mango.







Victoria Cheromcka R(B)
MauiVictoria@gmail.com

Cell: (808) 276-7130

Residential - Realtors Association of Maui
© 2012 RAM

Date: 03/06/2013 Customer Photo Gallery

MLS #:352862 ACTIVE

Address: 1342 Kahoma St

Bedrooms/Baths: 3 / 1.00 **Unit: Living Area SqFt:** 792 **Res Condo:** No

Lanai SqFt - Covered/Uncov:

Land SF/Acres: 8346 / 0.1916 **Year Built/Remodeled:** 1971 / 2011

Garage/Carport: /1
Ohana Bedrooms/Baths: /
Ohana Living Area SqFt:

View: Garden View Waterfront: None

Type: Single Family

TMK: 2 - 4 - 5 - 030 - 084 - 0000

District: Lahaina

Subdivision: Waihikuli Terrace **Neighborhood:** Lahaina

Pool:

Central A/C House: No Tax Year Ending: 2012 Property Taxes \$/Mo: 208.66

Tax Exemption: \$ 0
Association Dues:
Maintenance Fee \$/Mo:

List Price: \$385,000 Fee Simple

Original Price: \$430,000

Potential Short Sale: No REO: No
Listing Date: 7/16/2012 DOM: 233
Listing: Exclusive Right to Sell
Sold Price: Short Sale:
Contract Date: Concessions:

Closing Date: Sold Terms:

Listed by: Whalers Realty Inc

Priced to sell, 3 bedroom plantation style home in the heart of Lahaina. Walking distance to the beach and shopping centers. Big backyard that is big enough for a cottage. Great starter home or for an investment property. This home needs some TLC. Please allow 48 hrs notice for showings, prefer 11 am or later. Sold As-Is. Make an offer.







Victoria Cheromcka R(B)

MauiVictoria@gmail.com

Cell: (808) 276-7130

Residential - Realtors Association of Maui

Date: 03/06/2013

Customer Photo Gallery





MLS #:354968 ACTIVE

Address: 912 N Hokeo Pl

Bedrooms/Baths: 3 / 1.00 **Unit: Living Area SqFt:** 1056 **Res Condo:** No

Lanai SqFt - Covered/Uncov:

Land SF/Acres: 7235 / 0.1661

Year Built/Remodeled: 1982 /

Garage/Carport: /2
Ohana Bedrooms/Baths: /
Ohana Living Area SgFt:

View: Mountain
Waterfront: None

Type: Single Family

TMK: 2 - 4 - 5 - 031 - 095 - 0000

District: Lahaina **Subdivision:** Kelawea **Neighborhood:** Lahaina

Pool:

Central A/C House: No
Tax Year Ending: 2012
Property Taxes \$/Mo: 72.00
Tax Exemption: \$ 300,000

Association Dues:
Maintenance Fee \$/Mo:

List Price: \$419,000 Fee Simple

Original Price: \$500,000

Potential Short Sale: Yes REO: No
Listing Date: 1/24/2013 DOM: 41
Listing: Exclusive Right to Sell
Sold Price: Short Sale:
Contract Date: Concessions:

Closing Date: Sold Terms:

Listed by: ERA Pacific Properties

3-br house in a well sought neighborhood at the end of a cul-de-sac. Good size yard with plenty room for parking. Information obtained from Hawaii Information Services. Buyer and Buyer's agent to conduct due diligence on the property. Short Sale subject to lienholder's and court approval. .To be sold "AS IS".







Victoria Cheromcka R(B)
MauiVictoria@gmail.com

Cell: (808) 276-7130

Residential - Realtors Association of Maui



Date: 03/06/2013



MLS #:355410 ACTIVE

Address: 58 Aholo Rd

Bedrooms/Baths: 3 / 2.00 **Unit: Living Area SqFt:** 2120 **Res Condo:** No

Lanai SqFt - Covered/Uncov: 48 / 600

Land SF/Acres: 7505 / 0.1723

Year Built/Remodeled: 2002 /

Garage/Carport: /
Ohana Bedrooms/Baths: /

Ohana Living Area SqFt: View: Garden View Waterfront: None Type: Single Family

TMK: 2 - 4 - 6 - 004 - 030 - 0000

M

District: Lahaina

Subdivision: Puamana Nui

Neighborhood:

Pool:

Central A/C House: No **Tax Year Ending:**

Property Taxes \$/Mo: Tax Exemption: \$

Association Dues: 300
Maintenance Fee \$/Mo:

List Price: \$459,900 Fee Simple

Original Price: \$459,900

Potential Short Sale: No REO: Yes Listing Date: 3/1/2013 DOM: 5

Listing: Exclusive Right to Sell


Sold Price: Short Sale:

Contract Date: Concessions:


Closing Date: Sold Terms:

Listed by: Hawaii Life RealEstate Brokers

Great Lahaina home with flexible floor plan in Puamana Nui. Close to the beach, dining, shopping, and more. Level lot with a fenced yard. For ALL CASH OFFERS, the Grantee(s), or purchaser(s), of the Property may not re-sell, record an additional conveyance document, or otherwise transfer title to the Property within 60 days following the Grantor's execution of this Deed. All offers will be delivered to the Seller upon receipt, however the Seller will not counter any offers until the property has been on the market for a full 5 days from the date the property is entered into the MLS. Bank of America Prequalification required on all offers. Please allow 2-3 business days for seller response.








Victoria Cheromcka R(B)
MauiVictoria@gmail.com

Cell: (808) 276-7130

2012 STATE OF HAWAII WATER QUALITY MONITORING AND ASSESSMENT REPORT:

Integrated Report to the U.S. Environmental Protection Agency and the U.S. Congress Pursuant to §303(d) and §305(b), Clean Water Act (P.L.97-117)





The Hawaii Department of Health Honolulu, Hawaii December 2012

2012 Waterbody Assessment Decisions [Integrated 303(d) List/305(b) Report for Hawaii] Chapter 3

- New 303(d) listings are shaded, bold and italicized in the table, as are any changes for previously listed waters.
- Stream codes: EN = Entire Network, EE = Entire Estuary, ER = Entire Reservoir, EW = Entire Wetland, EL =
- Kawaihae Harbor and Honokohau Harbor, and for all areas from the shoreline at mean lower low water to a distance time, were then listed as separate entities from similar named sampling stations, convention continued for this cycle. 100 fathoms of specified area), O = Oceanic (area beyond open coastal), E = Estuary, K = Kona (all marine waters Marine Codes: B = Bay (as specified within HAR §11-54-6), C = Open Coastal (fronting areas within 1000' and 1000m seaward (see HAR 11-54-6)), P = Pearl Harbor; * = Listings from previous reporting cycles which, at that of Hawaii Island from Loa Point, South Kona District, clockwise to Malae Point, North Kona District, excluding
 - data, 2 times the standard), V = visual listing from 2001-2004, Y = previous listing from 1998 or earlier, T = TMDL Decision Codes: ? = unknown, N = not attained, A = attained, Ac = attained (with combined season data), Nc = not attained (with combined season data), N1 = not attained (by 2 times the standard), N1c = not attained (by combined approved for parameter.
 - Parameter Codes: Total N = total nitrogen; NO3+NO2 = nitrate+nitrite nitrogen; Total P = total phosphorus; TURB = turbidity; TSS = total suspended solids; chl-a = chlorophyll a; NH4 = ammonium nitrogen; PO4 = phosphate.
- Category: 1 = All uses attained, 2 = Data show some uses attained, 3 = Not enough data to evaluate, 4 = Data show at least one use not attained, but no TMDL needed, 4a = TMDL approved, 5 = Data show at least one use not attained, TMDL needed. *
- **TMDL Priority Codes:** High (H), Medium (M), and Low (L) priority for initiating TMDL development within the current monitoring and assessment cycle (through October 31, 2011), based on current and projected resource availability for completing the TMDL development process. IP = TMDL development in progress.
- For this report, assessed water bodies were sorted by island (north to south), then into the streams category (salinity below 0.5 ppt) or the marine (coastal) category (salinity above 0.5 ppt).

sed													
	Waterbody Type	Scope of Assessment	Geocode ID	Season	enterococci	N lstoT	NO3+NO2	9 lstoT	аяит	SST	Other Pollutants	Category	TMDL Prioity
	Stream	N	6-5-20		<i>c.</i>	C	~	~	C	c.		n	
E. Wailuaiki St	Stream	EN	6-4-16		۷.	<i>ر.</i>	<i>c.</i>	٥.	<i>c</i> .	٥.		က	
Haipuaena	Stream	EN	6-4-07		<i>ر.</i>	٥.	<i>ر</i> .	٥.	C	٥.		က	
Hanawi	Stream	N H	6-4-22		<i>ر.</i>	<i>C</i>	c.	٥.	<i>c</i> .	۷.		က	
Hanehoi	Stream	En	6-3-11		<i>ر.</i>	<i>ر.</i>	<i>c</i> .	٥.	с·	٥.		က	
Hawawana St	Stream	EN	6-3-13		<i>ر</i> .	<i>ر.</i>	c.	<i>ر.</i>	<i>c</i> -	<i>c</i> .		က	
Hoalua	Stream	EN	6-3-12		<i>c</i> .	<i>c.</i>	٥.	٥.	с·	٥.		က	
Honokohau	Stream	EN	6-1-11	Dry	<i>ر</i>	⋖	⋖	⋖	A	⋖		2,3	
Honokohau	Stream	EN	6-1-11	Wet	<i>ر.</i>	Ac	Ac	Ac	A	Ac		2,3	
Honokowai	Stream	EN	6-1-07		<i>ر</i> .	٥.	<i>ر.</i>	٥.	>	<i>د.</i>		3,5	Σ
Honolua	Stream	EN	6-1-10		<i>ر</i> .	٥.	٥.	<i>ر</i> .	٥.	٥.		က	
Honomanu	Stream	EN	6-4-09		<i>ر</i> .	ċ	خ	c.	<i>ر</i> .	٥.		က	
Honopou	Stream	EN	6-3-08	Wet	<i>ر</i> .	<i>C</i> -	<i>ج</i>	<i>ر</i> .	4	<i>c</i> .		2,3	
Hoolawa	Stream	EN	6-3-09		<i>ر.</i>	C-	<i>د</i> .	<i>c</i> -	<i>ر</i> .	٥.		က	
lao	Stream	EN	6-2-09		<i>ر.</i>	<i>ر</i> .	<i>د</i> .	<i>c.</i>	>	c.	Trash	3,5	M
Kaaiea	Stream	EN	6-4-02		٥.	<i>ر.</i>	<i>ر.</i>	ر.	٥.	· .		က	
Kahakuloa	Stream	EN	6-2-03	Dry	<i>ر</i> .	A	4	A	⋖	⋖		2,3	
Kahakuloa	Stream	EN	6-2-03	Wet	<i>ر</i> .	٥.	٥.	٥.	⋖	<i>c</i> .		2,3	
, Kahana St	Stream	EN	6-1-08		<i>C</i>	٥.	<i>ر</i> .	٥.	>	<i>ر.</i>	18.	3,5	M
Kahoma St	Stream	EN	6-1-05		<i>ر</i> .	٥.	<i>ر.</i>	<i>ر</i> .	>	٥.		3,5	M
Kailua	Stream	EN	6-3-14		<i>ر</i> .	٥.	٥.	<i>ر.</i>	٥.	<i>ر.</i>		က	
Kakipi	Stream	EN	6-3-07		<i>ر</i> .	٥.	٥.	<i>C</i> -	٥.	<i>ر.</i>		m	
Kauaula	Stream	EN	6-1-04		٥.	٥.	<i>c.</i>	Ç.	٥.	<i>c.</i>		က	22
Kaupakulua	Stream	EN	6-3-03		<i>ر</i> .	<i>ر</i> .	ç.	С·	<i>ر</i>	с·		က	
Kolea	Stream	EN	6-4-03		<i>ر</i> .	<i>ر</i> .	<i>ر.</i>	<i>ر.</i>	<i>ر</i> .	<i>c</i> .		3	

															*	*						*	X				
	JDMT Viivoi19					Σ	_			Σ	≥				Σ	Σ	7		7			Σ	Σ	Σ	7		
	Category	m	8	8	8	2,3,5	2,3,5	က	8	2,5	3,5	2,3	8	က	2,5	2,3,5	2,3,5	3,5	2,3,5	က	က	2,5	2,3,5	2,5	3,5	2,3,5	3,5
	Other Pollutants																										
	7HN	c.	~	<i>c.</i>	<i>c.</i>	c.	<i>ر.</i>	٥.	C-	Z	۷.	٥.	Ç.	c.	2	z	Z	Ç.	<i>ر.</i>	<i>ر.</i>	<i>c</i> .	>	<i>c.</i>	2	Z	<i>ر.</i>	z
	срן-9	C	~	<i>c.</i>	C-	z	<i>c.</i>	c.	<i>c.</i>	z	<i>ر.</i>	٥.	c.	<i>c</i> -	z	⋖	Z	Ç.	<i>ر.</i>	<i>ر</i> .	<i>د</i> .	V	z	z	N	<i>ر.</i>	z
	аяит	C	C-	c.	<i>c.</i>	z	z	٥.	<i>ر</i> .	z	z	c.	<i>د</i> .	C-:	z	4	<i>ر</i> .	خ	z	<i>ر</i> .	٥.	z	z	z	٥.	z	z
	9 lstoT	<i>~</i>	٥.	c.	c.	c.	<i>~</i>	<i>ر.</i>	<i>c.</i>	2	<i>c</i> .	٥.	<i>c</i> .	<i>د.</i>	A	⋖	Z	خ	<i>ر</i> .	<i>د</i> .	<i>ر</i> .	A	<i>خ</i>	z	N	<i>ر</i> .	۲.
	20N+EON	c.	۷.	٥.	c.	<i>~</i>	<i>د</i> .	<i>ر.</i>	<i>د</i> .	z	z	٥.	<i>د</i> .	<i>د</i>	Z	4	N	5	<i>ر</i> .	<i>ر</i> .	5	Z	<i>خ</i>	Z	N	<i>ر.</i>	z
G	N lstoT	<i>C.</i>	۷.	۷.	<i>c.</i>	<i>ر</i>	<i>ر.</i>	<i>ر.</i>	<i>ر.</i>	⋖	<i>ر.</i>	<i>c.</i>	٥.	<i>ر</i> .	4	z	N	<i>ر.</i>	<i>ر</i> .	<i>ر</i> .	<i>ر.</i>	A	<i>ر</i> .	Z	Z	<i>ر.</i>	z
Vater	enterococci	c	<i>ر</i> .	<i>c</i> .	<i>ر.</i>	⋖	A	<i>ا</i>	<i>ر.</i>	A	<i>د</i> .	A	<i>ر.</i>	خ	A	Ç.	A	z	⋖	5	<i>ر</i> .	⋖	٨	A	٥.	4	<i>ر</i> ،
arine \	Wet/Dry Criteria	dry	dry	dry	dry	dry	dry	dry	dry	dry	dry	dry	dry	dry	dry	dry	dry	wet	dry	dry	dry	dry	dry	dry	dry	dry	dry
MAUI Marine Waters	Geocode ID	HIW00084	HI616569	HI839739	HI525524	HI253548	HI846900	HI287670	HI996835	HI797917	HIW00165	HI553820	HI229021	HI432902	HI412391	HIW00139	HI280286	HI985873	HIW00024	HI901232	HI385800	HI643627	HIW00022	HI160433	HIW00195	HIW00104	HIW00105
	Scope of Assessment	Ahihi-Kina'u Natural Area Reserve	Alaeloa Beach	Awalua Beach	Father Jules Papa	rth	H.A. Baldwin Beach Co. Pk.	Hamoa	Hana Bay	Hanaka'o'o Beach Co. Pk.	Hanaka'o'o station*	Hata's	Honokeana Bay	Honokohau Bay	Honokowai Beach Co. Pk.	t. to Kaanapali	Honolua Bay		ch Co. Pk.	B	Huakini Bay	Ka'anapali (Kahekili Beach)	Ka'anapali (Sheraton Kaanapali Shoreline)	inahina Condo Shoreline)			Kahului Harbor (Bay)
	Waterbody Type	U	ပ	O	ပ	ပ		ပ	ပ	O	ပ		ပ			O						O	O				В
													1		10.	V			1			١.	J				

**

**

Waterbody E Kihei Coast-Kealia Pond C Kihei Coast-Kealia Pond C Kihei Coast-Kulanihakoi C Kihei Coast-Lipoa-South C Kihei Coast-Luana Kai C Kihei Coast-Maui Coast C Kihei Coast-Mokulele C Kihei Coast-Mokulele C Kihei Coast-South Kam II C Ku'au Bay C Ku'au Bay C Lahaina Bay C Lahaina Bay C Lahaina Harbor	Scope of Assessment alia Pond awakapu* anihakoi ba-South na Kai ui Coast culele tri Kam II k (VFW)	D 0 4 8 3 1 5 7 7 7 7 7 7 7 7 7 7 7 7 7 7 7 7 7 7	dry dry dry dry dry a dry	Z ~ ~ ~ ~ ~ ~ ~ enterococci	N listoT ~ ~ ~ Z ~ Z ~ Z ~ ~ ~ ~ ~	SON+KON ~ Z Z ~ Z Z Z Z Z Z Z Z Z Z Z Z Z Z Z	9 lstoT 8AUT	chl-a	7HN	Other	Category	TMDL Viiority
	avakapu* anihakoi ba-South Ina Kai Li Coast kulele Ith Kam II k (VFW)	HIW00070 HIW00074 HIW00043 HIW00072 HIW00073 HIW00042 HIW00073 HIW00073 HIW00073					-	-	14			
	awakapu* anihakoi ba-South ina Kai ui Coast kulele tth Kam II k (VFW)	HIW00074 HIW00043 HIW00072 HIW00073 HIW00073 HIW00071 HIW00071 HIE50469					2	z	C-		3,5	I
	anihakoi ba-South ina Kai Li Coast kulele tth Kam II k (VFW)	HIW00043 HIW00072 HIW00073 HIW00072 HIW00071 HIW00071 HIE50469 HIE76573				500 500 500 700	5	Z	C		3,5	
	pa-South Ina Kai Li Coast vulele Ith Kam II k (VFW)	HIW00072 HIW00041 HIW00073 HIW00072 HIW00071 HI650469 HI276573				700 TO	Z	z	z		3,5	٦
	na Kai ui Coast kulele Ith Kam II k (VFW)	HIW00041 HIW00073 HIW00042 HIW00071 HI650469 HI276573					Z C	z	C-:		3,5	-
	ui Coast kulele Ith Kam II k (VFW)	HIW00073 HIW00042 HIW00071 HI650469 HI276573					Z	z	z		3,5	_
	th Kam II k (VFW)	HIW00042 HIW00071 HI650469 HI276573					Z	z	c.		3,5	_
	uth Kam II k (VFW)	HIW00071 HI650469 HI276573		~ ~ 4 °		-	Z C	z	ç.		3,5	_
	k (VFW)	HI650469 HI276573		~ 4 °		C.	۲.	Z	<i>ر</i> .		3,5	
		HI276573		4 0		5	ر. د	C	C		8	
				C	_	6	ن	C	C		2,3	
		HI852861		<u> </u>	<i>c.</i>	6	2	C	C-		8	
		HI674004	dry	٥.	ر. د.	خ خ	C.	C	c.		က	
		HI407363	dry	A	<i>c.</i>	c.	0.	٥.	٥.		2,3	
		HIW00137	dry	C.	c.	ن	Z	C	C		3,5	Σ
C Launiupoko St. Wayside	Wayside Park	HI558359	dry /	A	ر. د.	خ خ	Z	C-	c.		2,3,5	Σ
C Leho'ula Beach		HI884223	dry	خ.	رن د	5 . 5	ر. د	С·	C		က	
C Lower Pa'ia (Pa'i	Lower Pa'ia (Pa'ia Outfall station)	HI864937	dry /	A	с.	ن	Z	<i>C</i> -	<i>c.</i>		2,3,5	
C Ma'alaea Beach		HI058731	dry /	A	٥.	ن ن	Z	z	c.		2,3,5	
B Ma'alaea Boat Harbor station*	larbor station*	HIW00082	dry	٥.	z	Z	Z	z	c.		3,5	
B Ma'alaea Small Boat Harbor	Boat Harbor	HIW00140	dry	٥.	<i>ر</i> .	5	Z	z	<i>c</i> .		3,5	
C Mai Poina Oe Iau Beach Co. Pk.	ıu Beach Co. Pk.	HIW00025	dry /	A	<i>ر</i> ،	5	Z	C	C		2,3,5	7
	lu Beach Co. Pk. (Kihei N. station)	HI715975	dry ,	A	ر. د	Z Z	Z	z	C		2,3,5	
C Maka'alae Pt.		HI978171	, dry	<i>ر</i> .	<i>ر</i>	خ خ	ر. د	С·	<u>c</u> .		က	
	g Beach	HI245556	dry ,	A	ن	خ خ	5	<i>C</i> -	٥.		2,3	
	Makena Landing-Maluaka Beach	HIW00142	dry	ر.	z	Z Z	A	Z	z		2,3,5	
C Mala Wharf		HIW00171	dry	z	<i>د</i> .	Z C	Z	z	C		3,5	Σ

Chapter 3 - Assessment Table, page 87

		*	×																								
	TMDL Priority	_	Σ	7								7															
	Category	2,3,5	3,5	3,5	2,3	က	က	2,3	က	2,3	က	2,3,5	3	2,3,5	2,3,5	2,3	2,3,5	2,3,5	2,5	2,3	2,3	က	2,3	2,3	2,3,5	2,3	3
	Other Pollutants																										
	7HN	z	<i>ر.</i>	<i>ر</i> .	<i>ر.</i>	<i>c.</i>	<i>ر.</i>	c.	<i>c</i> .	<i>ر.</i>	<i>ر.</i>	2	<i>ر.</i>	<i>ر.</i>	<i>c</i> -	٥.	<i>ر</i> .	z	z	<i>ر</i> .	<i>ر.</i>	٥.	ر.	<i>ر</i>	z	<i>ر.</i>	c.
	сы-а	z	z	٥.	٥.	ç.	<i>ر.</i>	<i>ر.</i>	٥.	۷.	<i>ر</i> .	>	۲.	z	<i>ر.</i>	٥.	z	z	z	<i>ر</i>	۷.	<i>ر.</i>	<i>ر</i> .	<i>ر.</i>	z	<i>ر.</i>	c.
	аяит	z	z	٥.	٥.	٥.	٥.	٥.	٥.	<i>c.</i>	<i>ر</i> .	٥.	ć.	z	z	٥.	z	⋖	⋖	۷.	<i>ر.</i>	<i>ر.</i>	<i>ر.</i>	<i>ر.</i>	⋖	<i>ر.</i>	٥.
	9 IstoT	4	<i>ر.</i>	<i>ر.</i>	<i>c</i> .	<i>c</i> .	<i>ر.</i>	с·	<i>ر</i>	C	<i>ر.</i>	>	<i>ر.</i>	<i>ر.</i>	٥.	٥.	٥.	A	4	٥.	<i>ر</i>	<i>ر</i> .	<i>ر</i> .	٥.	A	<i>ر.</i>	٥.
	NO3+NO2	z	<i>ر.</i>	<i>ر.</i>	٥.	<i>c</i> .	<i>ر.</i>	<i>ر</i> .	с·	۷.	<i>ر.</i>	2	Ċ	<i>ر.</i>	٥.	٥.	с·	z	z	٥.	<i>ر.</i>	٥.	<i>ر</i> .	<i>ر</i> .	z	<i>ر</i> .	٥.
(0	N IstoT	z	<i>ر</i> .	<i>د</i> .	<i>ر</i> .	<i>ر.</i>	<i>ر.</i>	c.	<i>ر</i>	<i>ر.</i>	<i>ر.</i>	Þ	<i>ر</i> .	<i>ر</i> .	٥.	٥.	<i>c</i> .	z	z	٥.	<i>ر.</i>	۷.	<i>ر</i> .	<i>ر</i> .	Z	<i>ر</i> .	<i>c.</i>
Vaters	enterococci	٥.	<i>ر</i> .	2	A	c.	<i>ر</i> .	A	<i>c</i> .	A	<i>ر.</i>	A	<i>ر</i> .	A	⋖	A	A	<i>ر.</i>	A	A	A	۷.	A	A	٠	A	<i>ر.</i>
arine V	Wet/Dry Criteria	dry	dry	dry	dry	dry	dry	dry	wet	dry	wet	dry	dry	dry	dry	dry	dry	dry	dry	dry	dry	wet	dry	dry	dry	dry	dry
MAUI Marine Waters	Geocode ID	HIW00138	HIW00123	HI423064	HI847607	HI482300	HI227321	HI861961	HI519980	HI977299	HI983172	HI764060	HI176594	HIW00021	HI491359	HI740710	HI279887	HIW00144	HI756040	HI997014	HI462219	HI136430	HI339656	HI684864	HIW00143	HI167153	HI641109
	Scope of Assessment	Mala Wharf area	Mala Wharf-West Maui Coast	Maliko Bay	Malu'aka Beach	Mantokuji Bay	McGregor Pt.	Mokapu Beach Park	Mokulau	Mokule'ia Beach	Nahiku	Napili Bay	Nu'u Bay	Olowalu (Shorefront)	Olowalu (Teen Challenge)	Oneloa Bay Beach	Oneloa Beach (Big Beach) (Makena Bch Station)	Oneloa Beach (Big Beach)-Ahihi-Kinau	Oneuli Beach	Palauea Beach Park	Papalaua	Pepeiaolepo Bay	Polo Beach Park	Po'olenalena Beach	Poolenalena-Makena Landing	Puamana Beach Co. Park	Punalau
	Waterbody Type	ر ا	0	C	C	S	C	S	C	C	0	S	0	O	၁	၁	ပ	ပ	O	O	O H	O	S	S	S	O	O





HELU //21.

BALABALA SILA MUI, LAND USE COMMISSION

A RE ALH, MAMULI O KA OLELO A KA POE HOONA KULEANA.

No ka mea, na hooholo na Luna Hoona i na kuunu kuleana aina i ka olelo, he kuleana olalo ko Hauda Ruleana Helu 6549 ap 3 x4 ma ke ano Kultana Xui malalo o ke Ano Alodio iloko o kahi i oleloia malalo, a no ka mea Ma haani mai o na Handa nei ilako o Ha Waikona Dala aufomi, i mui Rumamawalu aala notro ke auprini Rule and iloko o la nina-Kolaila, ma keia Palapala Sila Nui, ke hoike aku nei o Kamehameha III., ke Alii nui a ke Akua i kona lokomaikai i hoonoho ai maluna o ko Hawaii Pae Aina, i na kanaka a pau, i keia la, nona iho a no kona mau hope alii ua hoolilo, a ua haawi aku oia ma ka Ano Alodio ia Cahaina i kela wahi a pau loa ma Panaewa ma ka mokupuni o Alawi ; penei na mokuna, Opana 3. Chomaka ana ma ke kihi akan a e holo an a Meena 34/2. Olon 1.61 Mane e pili ana me Neone buli Heema 66: Now 1.24 Keema 46° Olom 1.90 " Heema 48/2° Olom o. yo " akan 650 Olom 1.25 " Herma sop . Olom o.y1 " Herma 24 /4° Heik 0.56 " Keema 115 Hom 0.84 Heema 13. Hom 3.94 Keema 52/2° Heik 0.44 " " " Nawaakea allan 28 /4. Heik 1.26 " Herma yih. Keik 0.48 Man 21/4° Keik 0.38 10 ma 58/2 Hich 0.65 Otton 22/15 Hech 169 min alcan & Ame 023 and in atten syp. Hick 1.64 " Cotton Sty Mon 0.45 " ahite . Kahi Loi praline they " a pili and me in pool

Herris do the to the tract . At how how prience. athan 12 Has & 2.3. Faut a part and me to alika at an in that is a white hate because it. It so all here I habaniste una to prating 2 of the

I ha The o postina 2.09 Rober

apana H. Fahase. to homeaks some ma he to he Keik Hema a chold and Hermai 49 Olom s. yy Hant & hits and me to Olelalou. allan 14/2 dlow o sy allan 48/2 Hill o 41 Herma 51 Heile 2.86 10 alams 11- Cilian . Farlulo a hilli i Hahi i houmaka'i 0.06 Eka

Maloko o la man Apana

a oi iki aku, a emi iki mai paha. Ua koe nao i ke aupuni na mine minerela a me na metela a pau.

Homola

ua aina la i haawiia ma ke Ano Alodio a no kona mau hooilina, a me kona waihona, ua pili nae ka auhau a ka Poe Ahaolelo e kau like ai ma na aina alodio i kela manawa i keia manawa.

> A i mea e ikea'i, ua kau wau i ko'u inoa, a me ka Sila Nui o ko Hawaii Pae aina ma Honolulu i keia la Onaloba, 1854

Hamehameha Keom Cena

Register affect Cahreld Ou this 10 day of actober ad 1888 personally appeared before me Lilia who acknowledged that she executed the personing Instaument for the uses and forespores therein setferthe Chomas Brawn Registran of Cauceyances Coursed the 10 day of October US 1868 at 2 bilock & M.

Thamas Porowa Registora of Couveryours

Huhechall.

J. Naomi Kawas

Taiapala Nortilo ama Cike anauli na kanoka a pan ke nava mar awar a Hudsopali no Sahamao Mano ma ka asao mua no Maasii Kowas no Novoleele Cahen asso chas ~ a no na dola maikar o ha asao clea he Swatalea tumamadalu i haawi ma ka lima . Ka avas muas - Helaila - Ke haawe re a kuai a koolilo loa i kela onan maki apana aina a pan lea e waiho la ma l'anaeva Lahang Mani era hor ka alikealike oka apana a i amo ka apana 4 o ka Hulsando o Hanolas Nelu 6549 a Pelapala Sila New hai Hele 1731 elike mae i haikera he kulearra oracio ho Nausta ana lilo sa Keeheepali i olaloia malunasi ke Kahe malama o ka maka = hiki 1860 i na palena, aia noia i ka palapala hadilo mura a Hanola ia Ruheepale a via palapala he kake e haave in atie nei i ka soas elua - helailas o hela man apana ana una lelo · Ka asav elua a i koma men kope a duna hughanspored war wai hordina hai no ka manawa panale - a afa lolo no hai na men a fear malina iho aug lilo na hor ana anhaer and o na Kanacaac a ha aaso alua ai kana man hoculius aku no ka mas nawa panale o ka ili nal ma keia man apana and l hookaawale que i ko mali I thap me no a ar iki aku I mea e siaco ai ke kakan nei ka avad mus i kona incon a ke haspili nei i kana vila i kaia la chike o bet M to 1868

endorsed a certain promissing hote made by the said bolivado be fauntam for the said bolivado beauty Eight Hendrid Sollars hearing even date basement and fundable in Join Gears from date mithintenest at the rate of twelve pen cent for annual.

STATE OF HAWAII SUNDAU OF CONVEYANDES ABCEIVED FOR RECORD

1 A 45 L - 45

TRAR

Wal Cooper 160

Eike anance na Kanaka a pan. Owan o Mahulua (waking Kane make) o Thailite . Hona Clahu . He Kuai lilo log aku nei au in the abooper , a me Kona hoilina a me Kona panihasiahaka us ka manawa pun ols is Kela now apara aina e waiko ana ma Nopal a me Maulukekepa, Maikiko Cahre. Ko lana palena a pare na waiko ca ma Ka Sila Reio. Helu 121. oca no Ka apara 102 e haawi aku ia Warraii, ma Ka la alua o Seplemaby MX 1852 aia hoi. o Kela ama e waiho ana ma traitites, a un palena ia ma ka palapala kuai aina o Luhilani ia Mahulua, chaus ia mu ka la 3 o Maraki M H 1835 a na Kakan Kape ia ma Ko Ke Cenpuni Wals Kakau Kafe ma Ka Buke & Palapala Kuai aina ano alodeo ma Ka bia ke kumu o Ka hoolele an aku o keia ana, no Ka haawi and mai o Waloopen i na dala Elua Naneni o keia palapaly ha Locke o Ka loaa ana mai, holaila Ke Kuai leis loa. aku nei au i Keig mau apara aina a pare a me na mea a par laa e pilo pour ana, no Habisper us man wake la no ka manawa pan ol hui pu Kekahi ne hone hoiling Kana horko Kaurha, panihakahaka no ka wa pau ol, No Ka riaio o keia na Kakan an i Kan insa a na Kan koi i Kan Sila i keia la 4 o hov. 1858 Inhre since of

J & Chamberlang

Makulus

Register Office askufe . hournber 4. 1858 Plasenally appeared before my their day thankeles party to the foregoing instrument Vachuawledged that she executed the same jon the uses and purposes thenein delforth. Memas Brawn Deputy Registran of Conveyances

Reco alcoup. This 14 okays of Johnson at 1859 at 11 Oclock Ch Thomas Braine Deputy Registrar of Conceryances

Haudiz Sichemakemez

Ruheepaly

Bible anance na Kanaka a pan, ma Kuia polapala, Owar o I Handa a me duhemo hema koie waring ponoi he man Kamaaina a noho ana ma Sahaing, Mohupune . Many. He hocks after nei Keia palapala te havir nei mana ma ke kuan a ma ka havlimaning a makeia palapala he hoolito la a anu nei mana ia d'unhespalis a me hour man hooling a hooko Kanoka, a man luna hoopsnopono waiwar hooding no ha manana pau oly ma he and alsolio i Kele man wasie hapaleen Ruleana a frantoa. o mana e wacho la ma l'anaciva, Sahaina Mane o Kahapalua o Ka apana 3 a me ka hapalua o ka apana 4. o he Kuliana o I Wanola i hoikers ma ha Palapala dela New mamule o ha olelo a radiua Hoona o Ka" Hole 1731" a "Kuleana Welu boug" Malotto o Ka apana 3 he 2.07 Cha ria ta ili o has aina a pare. a e lilo ia Suche efali o ha hapatua o Keia Cepana aina i hoikiea moluna . Oia 1.03/2 Chap. Maloko o

Kr. apana 11 he 0.06 Cha via Ka ili a pan o Ka ana . a e lilo aku ias Hunespali o Ka hepalua o ia apana aina, via he 0.03 Cha.

Ein he Kunus o ha lilo ana ia ia o nas man ha falua aina la na hasive mai oia iloho o ho mana linia i horkahi dala e liste me la hai ana, a heia palapala, no laila na haawi lilo laa aku mana ia Huheepalis a me na mea pas, a pono e wacho ana maluna, a me na mea e pili pono ana maluna iho o na wahi la a me hana man hooiling, a horko kanoha, a man luna hooponopano waiwai hooiling, a i ha manana, panols. A maluna iho o mana hi koomalu ana ki kuz mai ki kahi me ke Reakia ana i to mana hukeana. No ka ocaio o keia na kakan mana i to mana man insa i keia la 27 o I anuani h th 1859 ma Sahaina. Mani

de Karaha o DR Karahaskan

a Maheka

Hanola O Keehemahema O

Samuary 1859 Hausla & Rekerhewakewa Sewerally asknowledged that they receited the foregoing instrument for the furfixes therein setferth, of the said He kurhewakewa being examined apart from herheusband declared that the executed the same without fear on confulsion of hem

Egent to take a knowledge ments ju the Island of Main

BOOK 11 PAGE 1--56

Muce Houp the 14 hay of Estrumy ast 1859 at 3 Delock Plan Momas Brown Defuty Rejection of Conneyauce

)k 26 35 l - 492 Il Austin mi ia la no. Ana lilo loa ia pa hales a me na mea malina iho - ame na onea e pili par ana ia heasier (k), i olelo in malina - ai hana men hovilina na horko lano ha a mema waihana. Elilo loa iaia a ia lakan no ka manawa pan alo ... A vevan non iho ano lai mopo honlina no makan kan i kropan nei me ka hoo hiki, ma ka oiaeo e hosko pano ina mea a pan ma keia palapala. - I harke no keia ke kakan nei ani kan lina ame kon Jala i keia lao 10 aeloba 1868

Smua o W.L. Holo Kaliki Thomas Prococes

Silia

hegisten affect Cahufs Du this 10 day of betoben ad 1868.

her ranally appeared before me Lilia who acknowledged the she executed the foregoing Instantion from the user and fur frozes therein detfeath, Thomas Brawn Registres of Counceyances lacured the 10 day of October US 188 at 2 belock & M. Shomas Brown Registres of Surveyances

Kuheepali,

J. Naomi Kawal

Talapala Medilo ama - Cike anouer na Kanaka a pan ke neva mai awaw o Kuhsepali no Lahamas Man ma ka asao mua - ao Maasii Kawas no Honolulu lahu asas chea - a no na dola onackar o ka asso clua he Swakalua tumamandalu. i haawi ma ka lima o ka ao ao muas - Melaela - ke haawe rei a kuai a koolilo loa i kela onan mahi apena aina a pan lor waite lama Panaewa Saharna Masi sia hor ka alikealike i ka apana a 3 amo ka. apana 4 o ka Hulaana. o Handas Ket 6549 a Palapala Sila New hai Hele 1931 elike meea i haikera he Kulaana aisio ko Nanola ana lilo sa Kuhcepali i ololoia malinasi ke Kahi malama o ka maka hiki 1860 i ma palena, aia noia i ka palapala hadilo omna a Hanola ia Huheepale a via polopola ke kohe e hasive ia atie nei i ka soas elua - helailas o kela man apena aena na belo i Ka asav alua ai kuna men hope a dema huspanopoised war wai horilina hai no ka manawa pan ole - ana lilo no hai na maa a jean malina iko sua lelo na koi ana anhaen anas o ne Kanacase v ka avas clua ai Kana man kocilines aku no ka me rana panale o ta ili nal ma teia man apana anno le hostaawale aus i ko male I thap one no a or ike ake I mea e viaco ac ke kakan nei ka avad mug i kona incora a ke hospili nei i kaisa vila, i kaia la chiker o Oct Mi B 1868

Manifo On they day of actober and 1868 at Sahama hersmally appeared before me Newheepale party to the programs witherment and acknowledged that has executed the same fix the uses and purposes therein set first Welliam ap Jones Retary Public

Recorded & surpared this to day of actober and 1868 at 9 Relock ATK Thomas Foracou Registres of Coursegances

El Fountain Althurs J. a.S. Cleghorn Martgage Deed

Inam all men by these passents that it Edward Goundain of the Island of Molokai Staluber a Santain & Riston have and I dulai of the I class of the total información información of the sum of one dellan to ser paid by anchebald of laghore of Howestelle Salound & leasen the nedight of which is headen acknowledged and for their good considerations tens morning do hereby grand langam delland convey undo the said and aprigns - Of that face described a avoid of Sand Commission to 416 a Docutaining described in down of Land Commission to BROS agridesting para - all that piece and pargel of Land upon which as new dwelling hande has began recently exected and described an Rayal Paters 16 2613 and the Voland of Milokais aforesain also the Land of Land Water feet in Molokai afendered - and duly recorded in the Bigistay Office in Handlelow indian 18 aprage 178 a like I how Believeds I how Justo IX Chairs 12 Harses 100 Sheift - 1 fishale Both Stock & Goods in Store at Molotan and Judge Loogle that may as place the Soods new Pin Stores - Wy Love and to hat the rank with So have and to hate the rame with all thenights previded appartances and improvements to the same belonging into the said Archibald I baghorn his hein and assigns & I Wheness the vaid Roseled & belighoon at the acquests and for the tempte and leskoop in the said Edward & Santour hath on the day of the date herest endorsed a certain promissing hote made by the said bedievade Countain for the sure of Sunsty tight Hendred dellars bearing even date Seremeth Had Judgable in Two Gears from

Date with interest at the rate of twelve pen cent for annune,

N. Kawae & Kalegraa Jo

A Gordon

Eike anance na Kanaka a pan ke nana mai ma kia pala pales - o marias o Masmi Hawae (wy ame Halespaa (k/ Kur Kun) male ne Lahaine Main asas muses . as It Gordan us in wahing how how no asav eluce - He haike are - a ka asao mua colelia malina, na haani na kuar and hoolilo loa aker i la avao chia i kela waki apana aina a paur loa e waiko la ma Pana ewa dahaina Mario sia hai ka alikealike a ka apeneze to o ke Kuleana o Nanola Neling 6549 a Palapala bila Michai Betwee 1/30 i lilo mai ai ia Hukechali ma ka la 27 . Samuali ad 1859. A na lilo mai hoi ia mano ma ka palapala hoolilo a Tucke tali i hanaia ma ka la chiker o Otatoka and 1868 na irrainica - a na Karena ma ka Ponte o te aufum - o kap alikealike o la apana e se e lookaawale ana i kahi i lilo in Makekau. beache 0.03 whatelelo nei - bin la meas ililo ai un hapalua aina la a ta avas eleca e o loleca maluna, na hanvi mai aia ina Dala Eleca Hanere - e like me ka haenco ma l'era talagrala - l'abrila un lito na aina i la arao chea - e tano man hosilina na nosto hano ha no ka manawa pan ole a ua lelo ne hai na men malina iko. ko ka ocaio o Fine un taking many i to mana maninoa i hua la 300 0 I etemalia ad 1844-ma Labaman Mains I ke makas of

Naomi Hawal Kona Xkaha George Kaleopan

Nawwina I lands sound of Many of Ou thes g. day of December ad 1844 a dahainer pensonally appeared before me George Halaspaas (ky and haome Hawas wy his wife known to me to be to perties de crisco in and who executed the foxegaine Instance went who resulted so to me that they executed the same peely and voluntarily for the uses and purposes Therein setfath. and the sace nami Hawacheni examined apart pour her husband acknowledger tome that who had soined the same unthant fear in contraint of herbushaci. Henry Deckenson for agent to take acknowledgments for the District of La Maina Hounded Fanganed this 14 day of Described at 1844 at 9 Octock am homas Brewn Restran of one eyanees

i Marakano

i lares

to the anauce na hanaka a pan ma Keier palapala : Aragae & h. Ka mea awar o & Mikalemii (k) no Kanolulu Mokintuni



Chas. L. Seybolt Notary Public,

District of Honolulu aforesaid First Judicial Circuit. Entered of record this 25th day of March A.D.1908 at 3:20 O'clock P.M. and compared. Registrar of Conveyances

Annie K. Kekuewa

To

A.N.Hayselden

Deed

Know all men by these presents, that I, Annie Kahoowaha Kekuewa, of Lahaina, Maui, for and in consideration of the sum of Sixty Dollars (%60.00) to me in hand paid by A. N. Hayselden, of Lahaina aforesaid, the receipt whereof is hereby acknowledged, do hereby give, grant, bargain, sell and convey unto the said A. N. Hayselden, his heirs and assigns forever, all of my one-half interest in and to that certain share in the "Hui Aina o Mailepai" at Kaanapali, County of Maui, Territory of Hawaii, described in R. P. 1663 to Konia, and by deed of B. P. Bishop to Hauola et al of record in Liber 13, page 84. My interest in the said lands being one-half of the share of Hauola, as his StampedS1. heir at law, in the following manner: Hauola and his wife Kuhemahema died without issue, Hauola leaving a brother living named Kuheepali. Kuheepali married Kamaiku and begot a daughter, Kawae by name. Kawae married Meek Kalawaia and having an issue one child named Annie Kahoowaha, the grantor herein. The other half of the Hauola share having descended from Kuhemahema to ner sister Kaaka to whom a daughter was born named Mele Makekau, who sold ber interest to H. P. Baldwin in deed dated May 23, 1898 of record in Liber 183 page 52.

To have and to hold the said demised premises with all the privileges and appurtenances thereunto belonging unto the said A. N. Hayselden, his heirs and assigns forever.

In Witness Whereof I have hereunto set my hand this 16th. day of March A. D. 1908.

Annie Kahoowaha Kekuewa

Territory of Hawaii,)

nt.

th.

Island of Oahu.) On this 24th day of March A.D.1908, personally appeared before me Annie Kahoowaha Kekuewa satisfactorily proven to me to be the person described in and who executed the foregoing instrument by the oath of Mrs. Mary A. Lee, a credible witness for that purpose to me known and by me duly sworn, and the said Annie Kahoowaha Kekuewa acknowledged to me that she executed the same freely and voluntarily for the uses and purposes thereon set forth.

Jno. A. Palmer Notary Public

First Judicial Circuit.

Entered of record this 26th day of March A.D.1908 at 9:00 O'clock A.M. and compared. What William Registrar of Conveyances.

This Indenture, made this 16th day of March, A.D.1908, by and be- J.Garcia tween Joaquin Garcia, of Wailuku, County of Maui, Territory of Hawaii, & wf. hereinafter throughout this instrument, designated as "Grantor"; and Mariano Boteilho, of Kula, County and Territory aforesaid, hereinafter To throughout this instrument designated as "Grantee";

Witnesseth: That said granter, for and in consideration of M.Boteilhouthe sum of Fifteen Hundred (\$1500.00) dollars to him in hand paid by said grantee, receipt whereof is acknowledged, does hereby give, grant, bargain, sell and convey unto said grantee, his heirs and assigns, all of that certain lot of land situated in the Ili of Halaula, in Wailuku, Stamped 6. County of Maui, Territory of Hawaii, containing an area of One and 38/100 acres, and being the same premises described in and conveyed by deed of Pali to H. Kuihelani, dated September 14th, 1865, and appearing of record in liber 21, on page 233 of the Registry of Conveyances at Honolulu.

To have and to hold the said hereinabove granted premises, together with all of the rights, privileges and appurtenances thereunto belonging, or in anywise appertaining, unto Mariano Boteilho, his heirs and assigns forever.

And the said grantor does hereby covenant to and with the said grantee that, at the time of the ensealing and delivery of these pre-

NO CONTRA

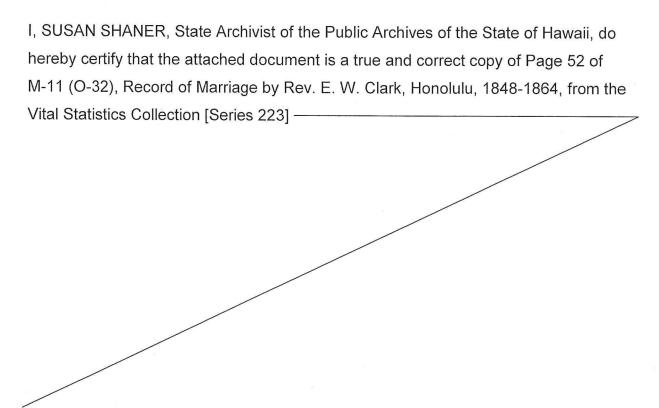
CES





STATE OF HAWAI'I DEPARTMENT OF ACCOUNTING AND GENERAL SERVICES

ARCHIVES DIVISION HAWAI'I STATE ARCHIVES 'IOLANI PALACE GROUNDS HONOLULU, HAWAI'I 96813



on file in the STATE ARCHIVES, at Honolulu, State of Hawaii.

Witness my hand and seal this 24th day of March, 2010 at Honolulu, State of Hawaii.

SUSAN SHANER, STATE ARCHIVIST

Lanf 4. 1849. Hookeiku Z Lula J Lany 11. 1849. Kalamaia ? Ke huewa } Lanf 12.1849 Reava Luluku } Jany 15.1849. Haniho -Wahmeinoa Keo ? Kepola? Thio? Lauf 16. 1849. Mano ? Kekapas } Jan 4 16.1849. Kekino V Paceluc ! Sant 5-18-1849. Manamaner Kuahun)



OFFICE OF HEALTH STATUS MONITORING

CERTIFICATE OF DEATH

Hnolulu	DISTRICT	BOOK (18	nolulu Deaths Bk. 4 65 - 1896)`
Honolulu	COUNTY	PAGE NO.	341
Name JACK MEEK			
Date of Death May 6, 1891		Sex Kane	Age <u>58</u>
Marital Status			
Race or Nationality			
Residence Kawaiahao			
Place of Birth Hawaii - Hapahaole		_Place of Death	
Cause of Death La Garipa			
Duration of Illness Years N	Months	_Days	Resident or Non-Resident
Attending Physician			
Cemetery or Place of Burial			
Date Recorded			LOCAL REGISTRAR

(1) PLACE OF DEATH County	TERRITORY OF HAWAII
Township Chause or Village or City No. O.M. Co	RECORD OF DEATH St. Registered No. (If death occurred in a hospital or in-
(2) FULL NAME Anne Can	hoowaha Achuera street and number.)
PERSONAL AND STATISTICAL PARTICULARS	MEDICAL CERTIFICATE OF DEATH
(8) SHX (4) COLOR OR RACE (5) SINGLE, MARRIED WIDOWED, OR DIVORCED (Write the word)	(16) DATE OF DEATH (Month) Day (Year)
(6) DATE OF BIRTH Sel, 6th, 1859 (Month) (Day) (Year)	(17) I HEREBY CERTIFY, That I attended deceased from
(7) AGE Syrs. 6 mos. 1 ds. or min.?	
(a) Trade, profession, or particular kind of work. (b) General nature of industry,	Tellopique Jabe, aspecultus
which employed (or employer)	i contraction of the second
(State or country) Howelle Saku, (10) NAME OF FATHER (11) BIRTHPLACE OF FATHER (State or country) Levelory Hawaee (12) MAIDEN NAME	Contributory (Secondary) (Duration) Lyps, Inos, de
(12) MAIDEN NAME OF MOTHER (18) BIRTHPLAOE OF MOTHER (State or country) Jahoohaa	(Signed) M. I. (Address) Assatz *State the Disease Causing Death, or, in deaths from Violent Causes state (1) Means of Injury; and (2) whether Accidental, Suicidal, or Homicidal.
(14) THE ABOVE IS TRUE TO THE BEST OF MY KNOWLEDGE (Informant) MA Many Tele (Address) Many Many J. H.	(18) LENGTH OF RESIDENCE (For Hospitals, Institutions, Transients or Recont Residents) At place of death
Filed SEP 12 1917 191 Hours	(19) PLACE OF EURIAL OR REMOVAL DATE OF BURIAL Cutholic Centley Aug. S., 1917. (20) UNDERTAKER (ADDRESS)
Registrar General, Territorial Board of Health.	Family hahains hea

JUN 3 0 2010

	FICATE OF DEATH
1 PLACE OF DEATH Horselulu	State Law of Housi Registered No. 4008
City Aprobable No 81	r Village
(a) Residence, No. 1937 Journe	Sty Ward, (If nonresident give city or town and State)
PERSONAL AND STATISTICAL PARTICULARS	MEDICAL CERTIFICATE OF DEATH
SEX BOLOR OR RACE OF DIVORCED (write the word) Lincol Harving Or DIVORCED (write the word) If married, widowed, or divorced Harving Or DIVORCED (write the word) If married, widowed, or divorced Harving Or Married So If married, widowed, or divorced Harving Or Married So DATE OF MRTM (month, day, and year) So OCCUPATION OF DECEASED (a) Trade, profession, or particular kind of work. (b) General nature of industry, functions or establishment in white amployed (or employer) (c) Namb of Prove Date Advances of the profession of the particular kind of work. (d) Namb of Prove Date Advances of the profession of the particular kind of work.	16 DATE OF DEATH (month, day, and year) 17 I HEREBY CERTIFY, That I attended deceased from. April 19, 1923, to April 19, 1923, that I last saw h. 22 alive on. and that death occurred, on the date stated above, at 3:30 m. The CAUSE OF DEATH® was as follows: CONTRIBUTORTS (Almorrhage Cefve Delivery (duration) yes
9 BIRTHPLACE (cliff own) Jones Colon, J. H.	(Secondary) of a normally Addition Glacente (duration) yrs. mos. ds.
10 NAME OF FATHER Landolph Newnes	if not at place of death? Date of
(State or country) 12 MAIDEN NAME OF MOTHER (CITY OF TOWN) 12 MAIDEN NAME OF MOTHER of MERCEWOW	What test confirmed disputes what To Hong, M.D. (Signed 1922 (Address) 52 5 7 18 20 20
(State or country) (State or country) (State or country)	State the Disease Causing Death, or in deaths from Violent Causes, state (1) Means and Nature of Injury, and (2) whether Aceldental, Suicidal, or Homicidal. (See reverse side for additional space.)
14 Informant Jacob Martin Lee (Address 937 Young 4 Entered APR 20'23, 194 Filed APR 20'23 19 APR 20'23 19 APR 20'23 19 APR 20'23 19	19 PLACE OF BURIAL, CREMATION, OR DEMOVAL Makiki Cemetery 20 UNDERTAKER 21LYA'S UNDERTAKING ESTABLISHMENT MORE MURINI St.

ACCOUNT THE IS A TRUE COPY OR ADSOLUTE OF LEGISLES OF THE HAWAI STATE DEPARTMENT OF HEALTH

Olum T. Onche, Ph.D.

STATE REGISTRAN



CERTIFICATE OF MARRIAGE

Lahaina

DISTRICT

Book

Maui Marriages 1904 - 1909

Maui

COUNTY

Page No.

3 (Lahaina)

NAME OF GROOM: J. MARTIN LEE

Age: 25

Age: 21

MARITAL STATUS BACHELOR X

WIDOWER

DIVORCED

RACE: American

RESIDENCE: Honolulu

NAME OF FATHER: J. Peter Lee

NAME OF MOTHER Mary Anne Lee

NAME OF BRIDE:

MARY ANNE NEWNES

YEARS

YEARS

MARITAL STATUS MAID X WIDOW

DIVORCED

NOT STATED

RACE: Half Hawaiian

RESIDENCE: Lahaina

NAME OF FATHER: Randolph Newnes

NAME OF MOTHER Annie Newnes

DATE OF LICENSE: December 4, 1905

LICENSE ISSUED BY: Edmund Hart

DATE OF MARRIAGE: December 20, 1905

PLACE OF MARRIAGE: Lahaina, Maui

MARRIAGE PERFORMED BY Rev. Father Thomas Gelven

NAMES OF WITNESSES: Louisa K. Hart / James Love


DATE RECORDED: January 4, 1906

D. P. Lawrence REGISTRAR

City PLACE OF BIRTH TERRITORY OF HAWAII
County of Dolan Free luly RECORD OF BIRTH
Township of
FULL NAME OF CHILDY State 12 months of the make supple-
Sex of "" Twin Number Legits Date of Sth
Males Or other of birth fisher (day) (year),
Full Martin Rel Full maiden name Znang New Years
Residence HONO/4/4 Residence HONO/4/4
Birthplace Hilo, HAWAII, T. H. Birthplace HONO MILL, CALL, T. H.
Occupation Motorman, TRANSIT Utility Occupation Public School Teacher.
Number of child of this mother
CERTIFICATE OF INFORMANT I HEREEN CERTIFY as to the facts of the birth of this child, and that the birth occurred on July
8th 1909, 850 p. n.
GIVEN NAME abled from a supplemen (Signature) Legaliel Alabet Informant.
tal report ALTERATIONS APPROVED 19 Address for pidan Materity Home
Secretary, Territorial Board of Health. Registrar
Filed Wy. 8 19 7 6 6 harlock Secretary, Territorial Board of Health.

CERTIFICATE OF LIVE BIRTH

STATE OF HAWAII DEPARTMENT OF HEALTH



HOUR OF BIRTH

ISLAND OF BIRTH

4:22 AM

OAHU

CERTIFICATE NO. 151 1932 - 001677

SEX

MALE

COUNTY OF BIRTH

HONOLULU

CHILD'S NAME

RANDOLPH MARTIN LEE JR.

DATE OF BIRTH

August 12, 1932

CITY, TOWN OR LOCATION OF BIRTH

HONOLULU

MOTHER'S MAIDEN NAME

MOLLIE ULULANI THOMAS

MOTHER'S RACE

PORTUGUESE

FATHER'S NAME

RANDOLPH MARTIN LEE SR.

FATHER'S RACE

CAUCASIAN HAWAIIAN

DATE FILED BY REGISTRAR

August 17, 1932

OHSM 1.1 (Rev.10/08) LASER

This copy serves as prima facie evidence of the fact of birth in any court proceeding. [HRS 338-13(b), 338-19]

ANY ALTERATIONS INVALIDATE THIS CERTIFICATE

CERTIFICATE OF LIVE BIRTH

STATE OF HAWAII DEPARTMENT OF HEALTH



HOUR OF BIR'TH

ISLAND OF BIRTH

7:52 AM

OAHU

CERTIFICATE NO. 151 1958 - 007252

SEX

MALE

COUNTY OF BIRTH

HONOLULU

CHILD'S NAME

MICHAEL KUMUKAUOHA LEE

DATE OF BIRTH

June 15, 1958

CITY, TOWN OR LOCATION OF BIRTH

HONOLULU

MOTHER'S MAIDEN NAME

SUNNY JEAN GUERRERO

MOTHER'S RACE

PART HAWAIIAN

FATHER'S NAME

RANDOLPH MARTIN

N LEE JR.

FATHER'S RACE

PART HAWAIIAN

DATE FILED BY REGISTRAR

June 18, 1958

OHSM 1.1 (Rev.10/08) LASER

This copy serves as prima facie evidence of the fact of birth in any court proceeding. [HRS 338-13(b), 338-19]

ANY ALTERATIONS INVALIDATE THIS CERTIFICATE

ALAN M. ARAKAWA Mayor

DAVID C. GOODE Director

ROWENA M. DAGDAG-ANDAYA Deputy Director

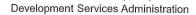
Telephone: (808) 270-7845 Fax: (808) 270-7955



COUNTY OF MAUI DEPARTMENT OF PUBLIC WORKS

200 SOUTH HIGH STREET, ROOM NO. 434 WAILUKU, MAUI, HAWAII 96793

Testimony Before the State Land Use Commission March 7, 2013 David C. Goode



CARY YAMASHITA, P.E. Engineering Division

BRIAN HASHIRO, P.E. Highways Division



STATE OF HAWAII LAND USE COMMISSION

Aloha Chair and Members of the Commission. My name is David Goode and I am the Director of the County of Maui's Department of Public Works. I have been either the Deputy or the Director of the Department for 10 years. The Department administers the County's grading and erosion control, subdivision, and building ordinances.

On January, 9, 2012, the Mayor signed Ordinance Nos. 3902 and 3903, which gave the Department the authority to address water quality from storm water in the subdivision and building permit processes. The ordinances required rules to be adopted in order to effectuate the program. The ordinances were backed by both the U.S. Environmental Protection Agency and the National Ocean and Atmospheric Administration, and the State Department of Health, Clean Water Branch, who helped us draft the ordinances as part of a Statewide strategy to help protect near shore waters.

On November 9, 2012, after presentation to the Maui Planning Commission and the public through public hearings, the Department adopted new rules under Hawaii Administrative Rules (HAR), Chapter 15-111, entitled "Rules for the Design of Storm Water Treatment Best Management Practices". The rules became effective on November 25, 2012. As noted in the rules' purpose section, the rules will "... establish controls ... of storm water runoff pollution to the maximum extent practicable... long term water quality is generally impacted by the volume and frequency of discharged pollutants. Therefore, the water quality of the ocean ... would be impacted more by the runoff from smaller frequent storms ... (which) water quality measures should be designed to mitigate water quality impacts...."

These rules do exactly that: provide for best management practices to minimize storm water runoff pollution to receiving waters such as the ocean.

It should be noted and understood that these rules are different and in addition to our rules for the *quantity* of runoff from a new project. These new rules specifically address water *quality*. However, storm water systems built into various projects *may* be able to address *both* quantity and quality of storm water in the same system.

Testimony of David C. Goode March 7, 2013 Page 2

Preliminary calculations for the proposed storm water retention facility for the Kahoma project meet both the storm water quantity and quality rules. This is primarily because the proposed design of the retention basin incorporates an outlet at the top of the facility, not the bottom or middle of the facility as is commonly seen when designing for quantity only. It is important to note that until detailed construction plans and calculations are submitted, we cannot make a final determination, however, in any event, the final design will incorporate storm water quantity and quality measures before being approved by our Department.

Therefore, Chair and Members, in my opinion, near shore water quality will be protected to the maximum extent practicable through the implementation of storm water quality measures as called for in Ordinance Nos. 3902 and 3903 and the Rules for the Design of Storm Water Treatment Best Management Practices.

Mahalo.

Sincerely,

DAVID C. GOODE

Director of Public Works

DCG:jso

s:\david2\testimony\testimony for state land use commission re kahoma residential